# 7<sup>th</sup> Annual Dust Storm Workshop Feb. 27, 2018

## New Polygon Dust Storm Warnings

Warning Coordination Meteorologist
National Weather Service, Phoenix

# Long-time Problems with NWS Dust Storm Warnings

- Covered very large areas
- Warning text mixed in with other unrelated weather alerts (e.g., wind, heat) creating user confusion
- Internally they were difficult and time-consuming to issue for NWS forecasters (many steps and text often had to be edited, making it error-prone)
- When Wireless Alerts started in 2012 NWS was plagued with extreme over-warning and targeting problems

### **WEA** Issues

#### Why people miles from Arizona's dust storm got alerts on their cell phones

Posted: Jul 20 2016 11:00 PM Updated: Jul 20, 2016 11:43 PM

By Derek Staahl CONNECT

MESA, AZ (3TV/CBS 5) - As a dust storm rolled through western Mericana and a December 2 Medicado y avenino.

al la marcha de la comitación de la comi comeangeancy calculus om Twiffen, with scame wondering why this immees<u>saac</u>gees weense konoeadkesest soo wiidkelly.

Riverside County folks, if you got a dust storm warning on our phone, Blythe is the area of concern. The Coachella allev is not affected!" wrote the National Weather Service fice in San Diego on Twitter.

eople in the Valley of the Sun first got an alert at 5:10 p.m., llowed by a second message a few minutes later with prrected information about limited visibility.

he reason for the widespread dissemination has to do with compatibility issue between the National Weather ervice's system for reporting dust storm warnings and the EMA-run Wireless Emergency Alert system, according to WS meteorologist James Sawtelle.

uring weather events like flash flood and tornado arnings. NWS meteorologists will draw a shape – a



ารสาทางสมาชิกเรอ (อาสาร์สารทำงานเป็น ท่านทางทางทางสาราช อากับ (that wasn't close to them. (Source: KPHO/KTVK)



tibility issue between the National Weather Service's for reporting dust storm warnings and the FEMA-run

IOCAL NEWS SOURCE: https://www.pe.com/2013/08/23 (The Press-Enterprise)

#### RIVERSIDE: Weather warning sends wrong message







By CASSIE MACDUFF | Press-Enterprise August 23, 2013 at 7:57 pm



Did you get the dust-storm warning from the National Weather Service on your smart phone on Thursday, Aug. 22?

A little before 6 p.m., my iPhone blared the long, loud, emergency tone. When I read the text, it didn't say where the storm was but it warned, "avoid travel" and "check local media."

Local media? That's us.

I asked our weather gurus about this dangerous storm.

They hadn't received any kind of news release from the weather service, and a check of the NWS website didn't yield anything. Googling finally revealed the problem was around Blythe and western Arizona.

Why were people in downtown Riverside being warned of a dust storm in Blythe and told to avoid

That was the new wireless emergency alert system at work, National Weather Service spokeswoman Susan Buchanan told me on Friday. In service a year, it's coming to a smart phone near you.

When there's severe weather - dust storm, tornado, hurricane - or danger of flash flooding, wireless carriers voluntarily broadcast the warnings to their customers, Buchanan said.

SOURCE: http://www.azfamily.com/story/32495057

## Two Big Changes

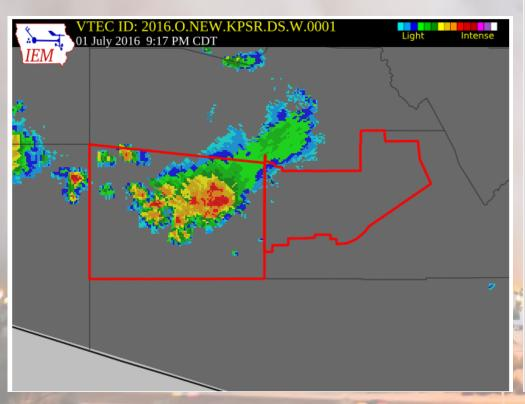
- New Public Zones
  - Established April 4, 2017

- New Polygon Dust Storm Warnings
  - Coming Soon

#### The Old...

#### Before Apr 2017

#### Dust storm warnings issued by public "zones"



WWUS75 KPSR 020217 NPWPSR

URGENT - WEATHER MESSAGE NATIONAL WEATHER SERVICE PHOENIX AZ 717 PM MST FRI JUL 1 2016

AZZ027-028-020400-

/O.NEW.KPSR.DS.W.0001.160702T0217Z-160702T0400Z/

SOUTHWEST MARICOPA COUNTY-

NORTHWEST AND NORTH CENTRAL PINAL COUNTY-

INCLUDING THE CITIES OF...GILA BEND...APACHE JUNCTION...

CASA GRANDE...COOLIDGE...FLORENCE

717 PM MST FRI JUL 1 2016

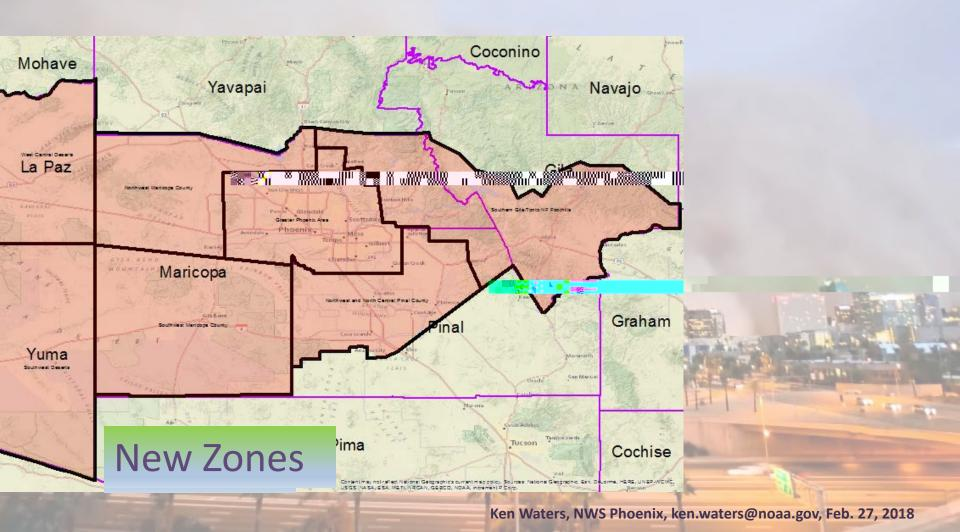
...DUST STORM WARNING IN EFFECT UNTIL 9 PM MST THIS EVENING...

THE NATIONAL WEATHER SERVICE IN PHOENIX HAS ISSUED A DUST STORM WARNING...WHICH IS IN EFFECT UNTIL 9 PM MST THIS EVENING.

- \* AFFECTED AREA...SOUTHWEST MARICOPA COUNTY AND WESTERN PINAL COUNTY INCLUDING GILA BEND...MOBILE...AND MARICOPA. AFFECTED ROADWAYS INCLUDE HIGHWAY 85 AND INTERSTATE 8.
- \* TIMING...UNTIL 9 PM
- \* WINDS...GUSTS OVER 40 MPH.

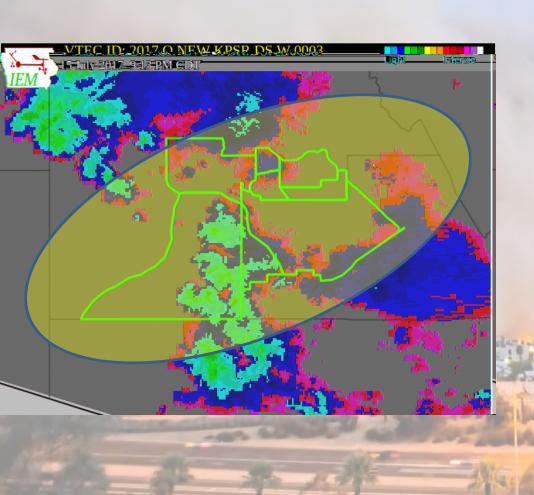
## New Zones for NWS Phoenix

Changed April 4, 2017



#### The Now...

#### April 2017 - Now +



WWUS75 KPSR 160213 NPWPSR

URGENT - WEATHER MESSAGE National Weather Service Phoenix AZ 713 PM MST Sat Jul 15 2017

AZZ540-543-548-550-551-160315/O.EXA.KPSR.DS.W.0003.000000T0000Z-170716T0300Z/
Buckeye/Avondale-Central Phoenix-East ValleySouth Mountain/Ahwatukee-Southeast Valley/Queen CreekIncluding the cities of Avondale, Cashion, Goodyear, Liberty,
Mesa, Chandler, Tempe, Gilbert, Sun Lakes, and Queen Creek
713 PM MST Sat Jul 15 2017

 $r_{\rm const}$  in the property of the property

: National Weather Service in Phoenix has issued a Dust Storm rning, which is in effect until 8 PM MST this evening. The

AFFECTED ARFA...The Phoenix Metro Area.

- \* TIMING...Through 8 pm.
- \* WINDS...Gusts as high as 40 mph.
- \* VISIBILITY...As low as one quarter of a mile.
- \* IMPACTS...Low visibilities in dust will produce hazardous driving conditions.

Ken Waters, NWS Phoenix, ken.waters@noaa.gov, Feb. 27, 2018

### Better?

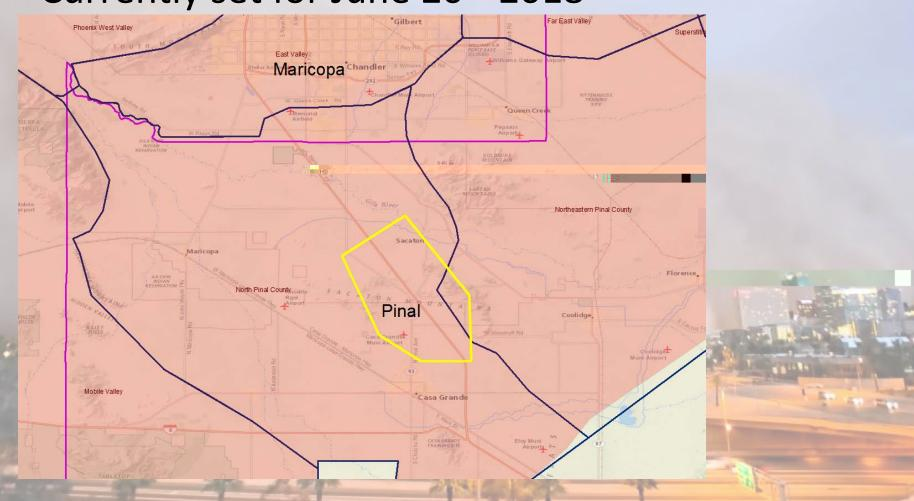
- Well, yes.....
- Warnings can now be issued for smaller areas
- BUT.... How are these getting to the public?
- Unless people check NWS website or watch media --they don't get the advantage
- Cell Phones STILL fire off across entire counties, sometimes hundreds of miles away



## The Future...

June 2018 [???] +

Currently set for June 20<sup>th</sup> 2018



## Why is This Important?

- Very quick for NWS to issue, thus providing more warning
- Less confusion--- it's now a Dust Storm Warning and not mixed in with other unrelated weather phenomenon
- Smaller warning footprint thus dramatically reducing the number of cell phone alerts sent

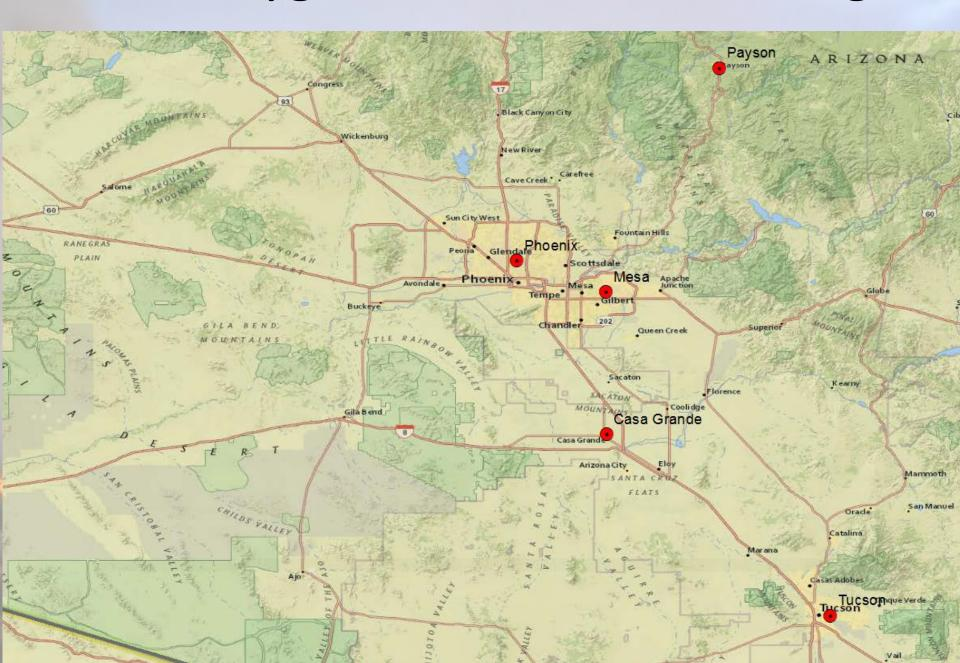
## Why is This Important?

 Wireless Emergency Alerts (PSA link)

 Once polygon warnings established the number of those alerted by cell phone will be dramatically reduced



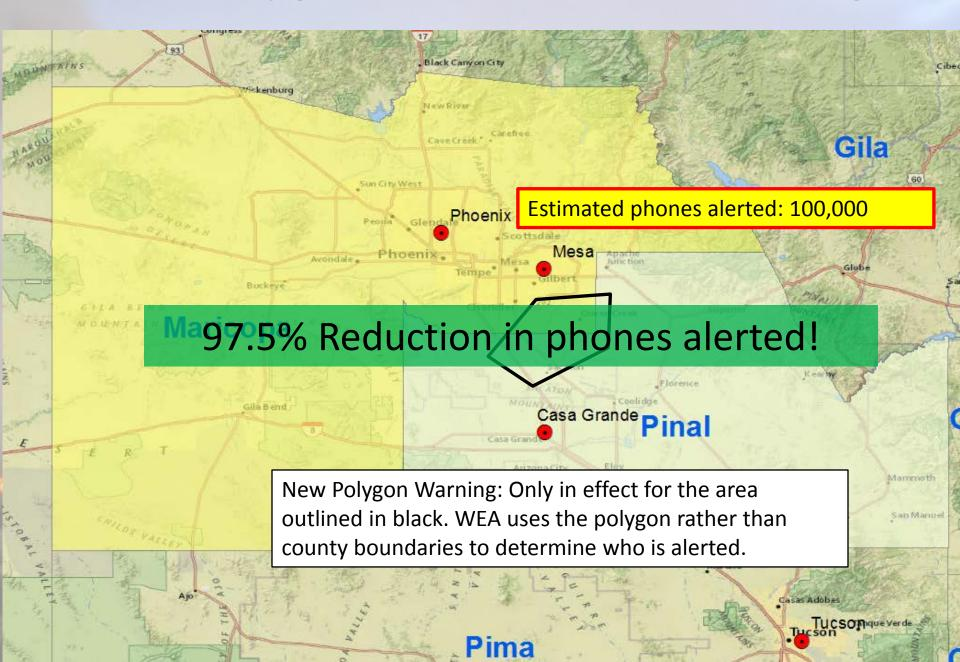
## New Polygon Dust Storm Warnings



## New Polygon Dust Storm Warnings



## New Polygon Dust Storm Warnings



### Mark the Date!

- June 20<sup>th</sup>, 2018
  - Initial offering will be ONLY Phoenix and Tucson weather offices
  - Nationwide a few months later
- Date occurring right in the onset of the monsoon season could cause some initial confusion, especially for media and emergency managers and responders!

Assuming it's not delayed for the 5<sup>th</sup> time....!

## **WEA Changes**

- System started 2012
- Programmed changes:
  - By Nov 2019
  - Reduced "overspill"
  - Increase from 90 chars up to 360
  - Spanish language
  - Map links
  - Additional enhancements being worked on by new NWS team



Source: https://www.recode.net/2018/1/8/16864564

After Hurricane Harvey and the California wildfires, the FCC is aiming to upgrade the country's wireless alert system

An early look at Chairman Ajit Pai's forthcoming reform.

By Tony Romm | @TonyRomm | Jan 8, 2018, 4:39pm EST





## Mile Markers Added to Warnings

New polygon
 warnings from
 NWS Phoenix will
 include mile
 markers beginning
 this summer!

```
Text Warngen: PHXSVRPSR
File Edit Options Version Tools Scripts Products
(WAR Province | 2004 Intarily MAN Spears | Fraction | Assuma | Lagota Observices
                             WMO TTAAII CCCC:
                                                             AFOS Cmd:
   THIS IS A TEST MESSAGE. Severe Thunderstorm Warning for ...
   Central La Paz County in west central Arizona...
   Riverside County in southern California...
               CS A C33 C 2 3 5 2 5 7 A MARY A 5 2 5 7 7 3 4 2 5 7 7 a severe
         thunderstorm was located near Ouartzsite, or 30 miles south of
         Parker, moving northeast at 55 mph.
          HAZARD...! ** YOU DID NOT SELECT ANY SEVERE WIND OR HAIL THREATS.
                   PLEASE CLOSE THIS WINDOW AND RE-GENERATE THIS WARNING! **!
         SOURCE...Radar indicated.
         IMPACT...! **YOU DID NOT SELECT ANY SEVERE WIND OR HAIL THREATS.
                   PLEASE CLOSE THIS WINDOW AND RE-GENERATE THIS WARNING! **!
         THIS IS A TEST MESSAGE. Locations impacted include...
          Blythe, Quartzsite, Nicholls Warm Springs, Blythe Airport, Bouse,
         Ripley, East Blythe and Ehrenberg.
         This includes the following highways...
          AZ Interstate 10 between mile markers 1 and 28.
        For your protection move to an interior room on the lowest floor of a
```

\* This includes the following highways...

AZ Interstate 10 between mile markers 1 and 28.

CA Interstate 10 between mile markers 143 and 156.

## Weather-Ready Nation

- The NWS is looking for Weather Ready Nation Ambassadors!
- Formal recognition of our partners to improve readiness, responsiveness, and resilience against extreme weather events.
- Sign up sheets are on the table up front.



Ken Waters

Ken.waters@noaa.gov

Personal Twitter: @wxphx

Office Twitter:

@nwsPhoenix

602-275-7002 x223



