
We Need Your Help!

Community Collaborative Rain, Hail, and Snow Network



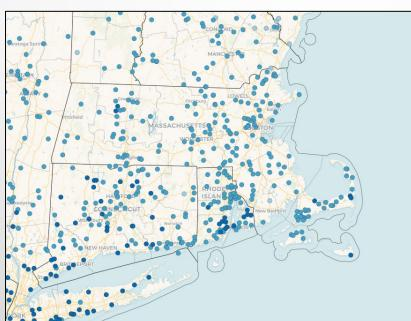


Volunteer Observers are Needed

<u>Get Involved in Citizen</u> <u>Science and Report Rain</u> <u>and Snow for CoCoRaHS!</u>

All that's required is a rain gauge. If you like watching the weather, this is for you!

This is a great activity for students to help reinforce math and science skills!







For More Information, Contact: Joe Dellicarpini, SNE CoCoRaHS Coordinator Joseph.Dellicarpini@noaa.gov Interested? Click Here to Sign Up & Become an Observer! Find Out More! www.cocorahs.org

Southern New England CoCoRaHS

Four Easy Steps:

CoRaHS

- 1. Sign Up: www.cocorahs.org
- 2. Get a rain gauge
- 3. View online training
- 4. Start reporting!





Southern New England CoCoRaHS

Reporting Is Easy!

Precipitation Re	port Form	Submit	Reset
Station Number :	MA-NF-1		
Station Name :	Norwood 1.3 NW		
*	Denotes Required Field		
2/13/2019	*Observation Date @		
7:00 AM 🔻	*Observation Time @		
	*Rain and Melted Snow to the nearest hundredth inch that h	as fallen i	in the
0.46 in.	gauge during the past 24 hours, or T for trace, or NA for unl	(nown. 🎯)
Observation Not	CS: (This will be available to the public)		
	Rain began around 8 PM last night and ended just before sunrise.		
New Snowfall			
o in.	Accumulation of new snow in inches to the nearest tenth @)	
o in.	Melted value from core to the nearest hundredth @		
Total Snow and Ice	on Ground at Observation Time		
0 in.	Depth of total snow and ice (new and old) in inches to the n	earest ha	f inch @
0 in.	Melted value from core to the nearest hundredth @		

Report your information online...







Or by mobile app!

Reading your rain gauge and reporting only takes a few minutes a day. If no rain or snow fell, just report zeros!

Southern New England CoCoRaHS

The Value of CoCoRaHS Reports

Over the past 15+ years, Southern New England observers have submitted:

- **Nearly <u>1.5 Million</u>** Daily Reports (Rain, snow, snow depth, & water content)
- **3,200+ Significant Weather Reports (Heavy rain, heavy snow, flooding, hail)**
- **7,600+ Condition Monitoring Reports (Effects of precipitation such as drought)**

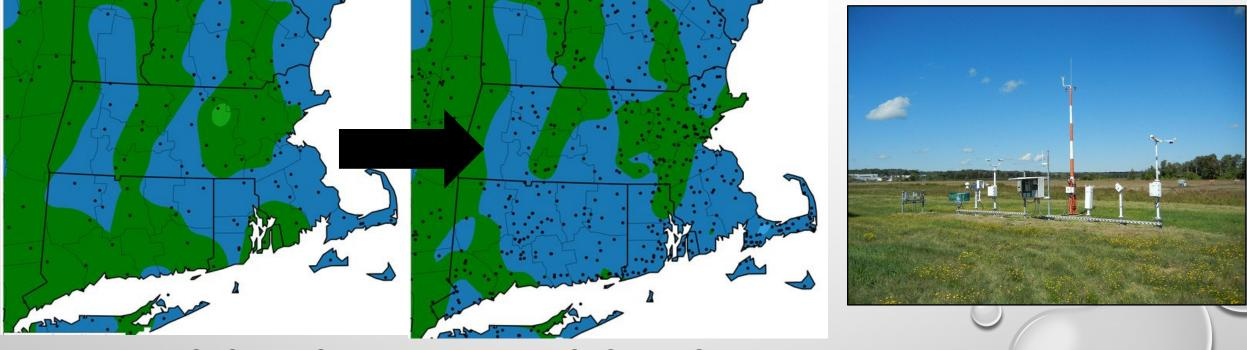
These reports...

- Are used by National Weather Service offices in real-time to monitor rainfall and snowfall reports during storms
- Are used by water resource officials, climatologists, and researchers to view changing precipitation patterns
- Were critical in assessing drought conditions in 2024

Why CoCoRaHS?



We Don't Live at the Airport!



Without CoCoRaHS


With CoCoRaHS

Observations from automated stations at airports can't capture the added detail provided by CoCoRaHS observers. Check out the difference on the maps above.

Become Involved in Citizen Science!

One small measurement to make...











<u>One giant impact that</u> <u>measurement makes upon the</u> <u>millions that depend upon water.</u>

The Collaborative, Community, Rain, Hail, and Snow Network