

### **New Marine Zones for Alaska**

To be implemented March 8, 2023

### **Key Points:**

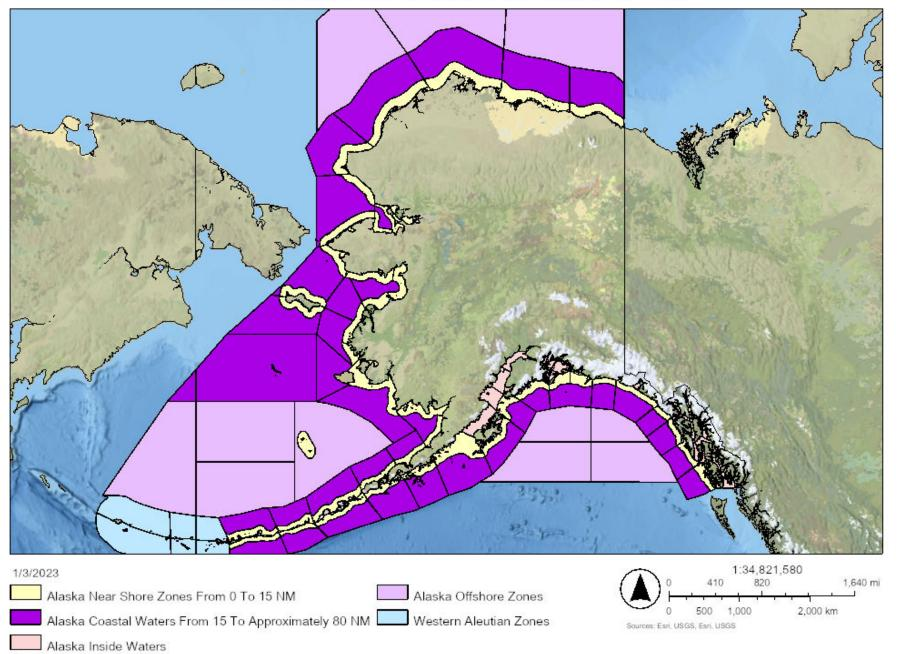
- In an effort to provide more specific marine weather information to our partners and the public, the National Weather Service Forecast Offices in Alaska have realigned Alaska's marine forecast zones.
- The planned changes will result in more geographically-representative forecasts, advisory, watch, and warning products.
- A 'nearshore' forecast zone will cover from the coastline out to 15 NM. A 'coastal' forecast zone will then exist from 15 NM out up to 100 NM.
- Other changes have been made to forecast zones in the eastern Gulf of Alaska, Prince William Sound, Aleutians, and Bering Sea.
- Due to all of these changes, most marine forecast zone names and numbers in Alaska will change.
- The outer boundaries of the coastal marine forecast zones previously denoted as out to 100 NM will not change. However, with the use of improved technology we are able to more accurately reflect the distance of these boundaries from the Alaska coastline. Each of these zone names will now include a more precise description of how far out they extend from the coastline.
- This change is part of a comprehensive plan to provide increased flexibility and improved accuracy of forecast, watch, warning, and advisory products in Alaska.

#### **Table of Contents:**

Statewide Map of the New Alaska Marine Zones	Page 2
Beaufort Sea Map and Table	Page 3 & 4
Prince William Sound Map and Table	Page 5 & 6
Eastern Gulf of Alaska Map and Table	Page 7 & 8
Western Aleutians Map and Table	Page 9 & 10
Eastern Aleutians Map and Table	Page 11 & 12
Kodiak Island to Cook Inlet Map and Table	Page 13 & 14
Bristol Bay Map and Table	Page 15 & 16
Saint Lawrence Island to Norton Sound Map and Table	Page 17 & 18
Kotzebue Sound Map and Table	Page 19 & 20

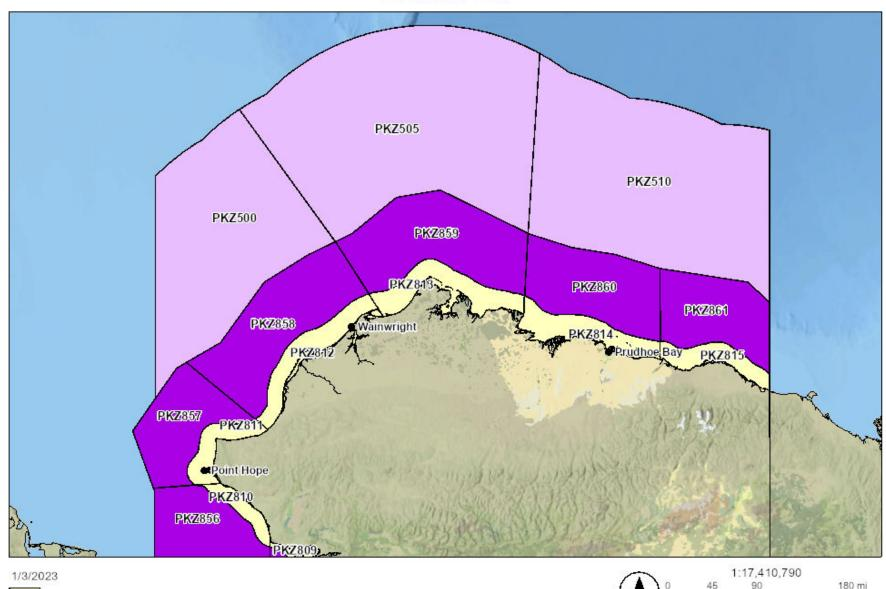


# Alaska Marine Forecast Zones (as of March 2023)

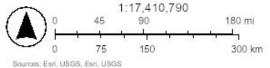




### Beaufort Sea





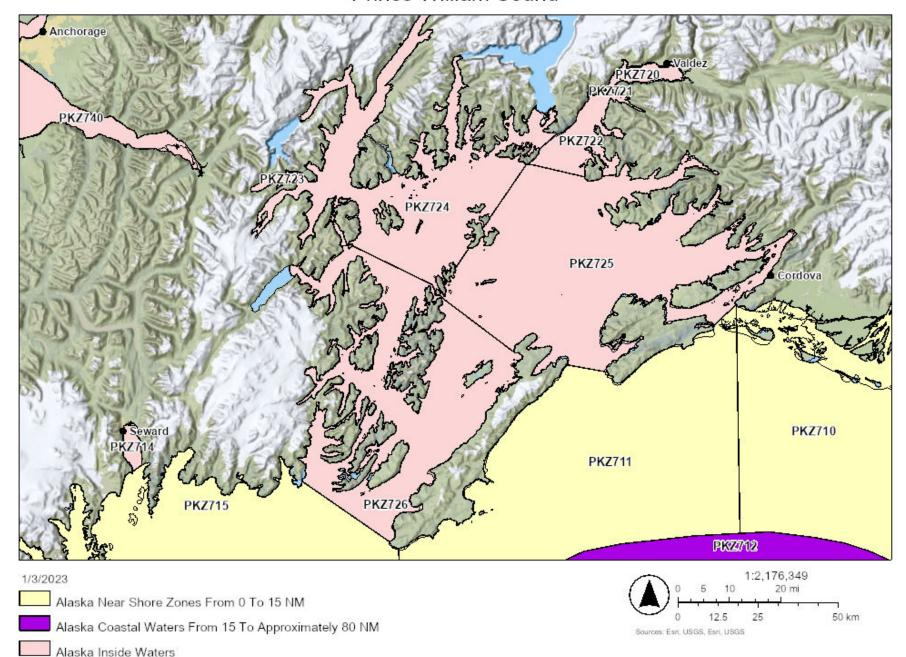


STATE AND ATMOSPHEA	WEA	THER	
NORA		SER	
E STATE OF CO	EN.	3315	

Alaska Marine Zone Numbers and Names (as of March 2023)	
Offshore Marine Forecast Zones	
Arctic Waters	
PKZ500: Western US Arctic	PKZ510: Eastern US Arctic
PKZ505: Central US Arctic	
Arctic Coastal Waters	
PKZ811: Cape Thompson to Cape Beaufort out to 15 NM	PKZ810: Cape Krusenstern to Cape Thompson out to 15 NM
PKZ857: Cape Thompson to Cape Beaufort from 15 to 85 NM	PKZ812: Cape Beaufort to Point Franklin out to 15 NM
PKZ813: Point Franklin to Cape Halkett out to 15 NM	PKZ858: Cape Beaufort to Point Franklin from 15 to 85 NM
PKZ859: Point Franklin to Cape Halkett from 15 to 75 NM	PKZ814: Cape Halkett to Flaxman Island out to 15 NM
PKZ815: Flaxman Island to Demarcation Point out to 15 NM	PKZ860: Cape Halkett to Flaxman Island from 15 to 80 NM
PKZ861: Flaxman Island to Demarcation Point from 15 to 75 NM	



### Prince William Sound

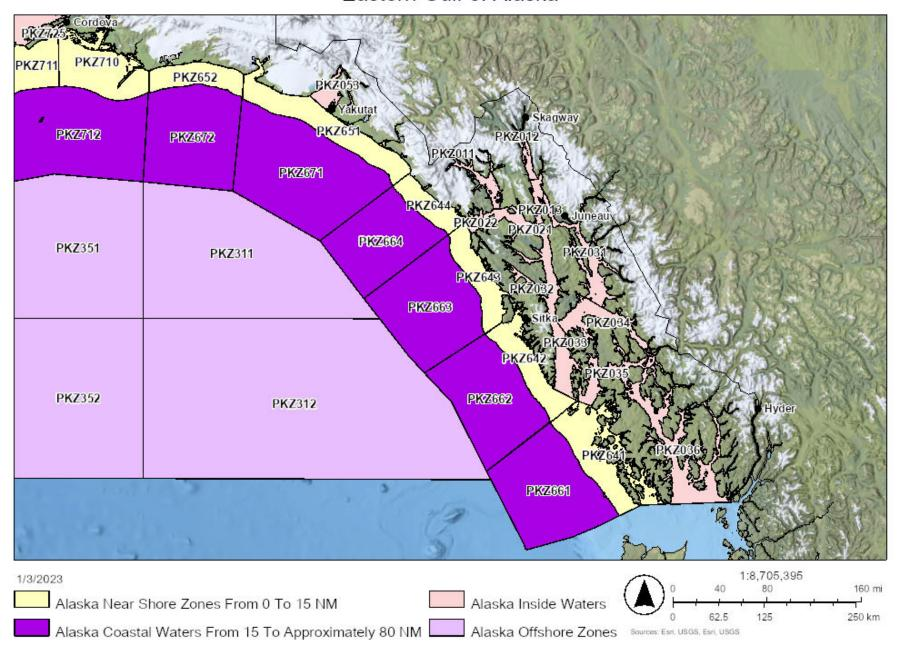




Coastal Marine Forecast Zones	
North Gulf of Alaska Coastal Waters	
PKZ710: Cape Suckling to Gravel Point out to 15 NM	PKZ726: Southwest Prince William Sound
PKZ711: Gravel Point to Cape Cleare out to 15 NM	PKZ720: Port of Valdez
PKZ712: Cape Suckling to Cape Cleare from 15 to 100 NM	PKZ721: Valdez Narrows
PKZ715: Cape Cleare to Gore Point out to 15 NM	PKZ722: Valdez Arm
PKZ714: Resurrection Bay	PKZ723: Passage Canal
PKZ724: Northwest Prince William Sound	PKZ740: Cook Inlet North of Kalgin Island
PKZ725: Central and Eastern Prince William Sound	



### Eastern Gulf of Alaska



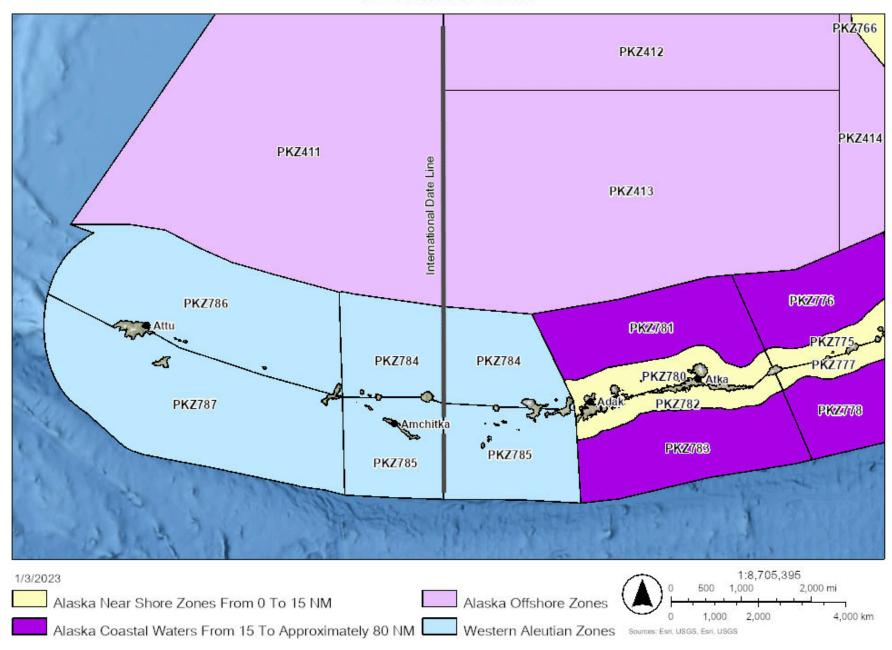


Offshore Marine Forecast Zones	
Eastern Gulf of Alaska Offshore Waters	Western Gulf of Alaska Offshore Waters
PKZ311: Gulf of Alaska North of 57° North and East of 144° West	PKZ351: Gulf of Alaska North of 57° North and West of 144° West
PKZ312: Gulf of Alaska South of 57° North and East of 144° West	PKZ352: Gulf of Alaska South of 57° North, North of 55° North and West of 144° West

Coastal Marine Forecast Zones	
Southeast Alaska Inner Channels	Southeast Alaska Coastal Waters
PKZ011: Glacier Bay	PKZ641: Dixon Entrance to Cape Decision out to 15 NM
PKZ012: Northern Lynn Canal	PKZ661: Dixon Entrance to Cape Decision from 15 to 90 NM
PKZ013: Southern Lynn Canal	PKZ642: Cape Decision to Cape Edgecumbe out to 15 NM
PKZ021: Icy Strait	PKZ662: Cape Decision to Cape Edgecumbe from 15 to 80 NM
PKZ022: Cross Sound	PKZ643: Cape Edgecumbe to Cape Spencer out to 15 NM
PKZ031: Stephens Passage	PKZ663: Cape Edgecumbe to Cape Spencer from 15 to 80 NM
PKZ032: Northern Chatham Strait	PKZ644: Cape Spencer to Cape Fairweather out to 15 NM
PKZ033: Southern Chatham Strait	PKZ664: Cape Spencer to Cape Fairweather from 15 to 85 NM
PKZ034: Frederick Sound	PKZ651: Cape Fairweather to Icy Cape out to 15 NM
PKZ035: Sumner Strait	PKZ671: Cape Fairweather to Icy Cape from 15 to 80 NM
PKZ036: Clarence Strait	PKZ652: Icy Cape to Cape Suckling out to 15 NM
PKZ053: Yakutat Bay	PKZ672: Icy Cape to Cape Suckling from 15 to 80 NM
North Gulf of Alaska Coastal Waters	
PKZ710: Cape Suckling to Gravel Point out to 15 NM	PKZ711: Gravel Point to Cape Cleare out to 15 NM
PKZ712: Cape Suckling to Cape Cleare from 15 to 100 NM	



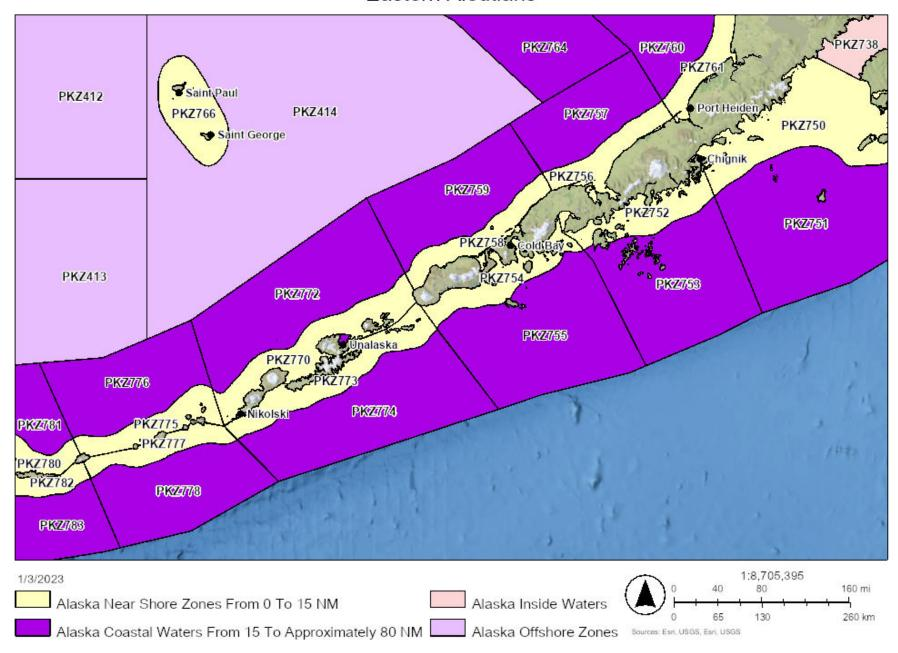
### Western Aleutians



Alaska Marine Zone Numbers and Names (as of March 2023)		
Offshore Marine Forecast Zones		
Bering Sea		
PKZ411: Bering Sea West of 180° and East of the International Date Line	PKZ413: Bering Sea 171° West to 180° and South of 56° North	
PKZ412: Bering Sea 171° West to 180° and North of 56° North	PKZ414: Bering Sea East of 171° West	
Coastal Marine Forecast Zones		
Southwest Alaska Co	pastal Waters and Aleutian Islands	
PKZ775: Nikolski to Seguam Island Bering Side out to 15 NM	PKZ782: Seguam Island to Adak Pacific Side out to 15 NM	
PKZ776: Nikolski to Seguam Island Bering Side from 15 to 85 NM	PKZ783: Seguam Island to Adak Pacific Side from 15 to 75 NM	
PKZ777: Nikolski to Seguam Island Pacific Side out to 15 NM	PKZ784: Adak to Kiska Bering Side	
PKZ778: Nikolski to Seguam Island Pacific Side from 15 to 75 NM	PKZ785: Adak to Kiska Pacific Side	
PKZ780: Seguam Island to Adak Bering Side out to 15 NM	PKZ786: Kiska to Attu Bering Side	
PKZ781: Seguam Island to Adak Bering Side from 15 to 85 NM	PKZ787: Kiska to Attu Pacific Side	



### Eastern Aleutians





**Offshore Marine Forecast Zones** 

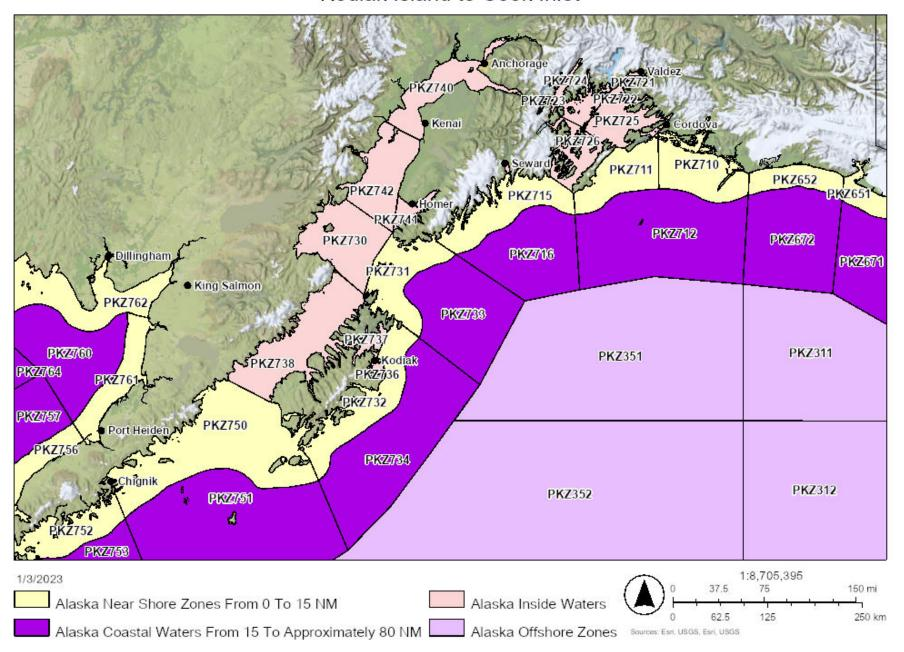
Bering Sea	
PKZ412: Bering Sea 171° West to 180° and North of 56° North	PKZ414: Bering Sea East of 171° West
PKZ413: Bering Sea 171° West to 180° and South of 56° North	

#### **Coastal Marine Forecast Zones**

North Gulf of Alaska Coastal Waters	Southwest Alaska Coastal Waters and Aleutian Islands (continued)
PKZ738: Shelikof Strait	PKZ772: Cape Sarichef to Nikolski Bering Side 15 to 85 NM
Southwest Alaska Coastal Waters and Aleutian Islands	PKZ771: Unalaska Bay
PKZ750: South of the AK Peninsula Sitkinak to Castle Cape out to 15 NM	PKZ773: Cape Sarichef to Nikolski Pacific Side out to 15 NM
PKZ751: South of the AK Peninsula Sitkinak to Castle Cape from 15 to 100 NM	PKZ774: Cape Sarichef to Nikolski Pacific Side from 15 to 85 NM
PKZ752: South of the AK Peninsula Castle Cape to Cape Tolstoi out to 15 NM	PKZ775: Nikolski to Seguam Island Bering Side out to 15 NM
PKZ753: South of the AK Peninsula Castle Cape to Cape Tolstoi from 15 to 100 NM	PKZ776: Nikolski to Seguam Island Bering Side from 15 to 85 NM
PKZ754: South of the AK Peninsula Cape Tolstoi to Cape Sarichef out to 15 NM	PKZ777: Nikolski to Seguam Island Pacific Side out to 15 NM
PKZ755: South of the AK Peninsula Cape Tolstoi to Cape Sarichef from 15 to 100 NM	PKZ778: Nikolski to Seguam Island Pacific Side from 15 to 75 NM
PKZ761: Bristol Bay from Port Heiden to Cape Chichagof out to 15 NM	PKZ780: Seguam Island to Adak Bering Side out to 15 NM
PKZ760: Bristol Bay greater than 15 NM	PKZ781: Seguam Island to Adak Bering Side from 15 to 85 NM
PKZ756: Port Heiden to Nelson Lagoon out to 15 NM	PKZ782: Seguam Island to Adak Pacific Side out to 15 NM
PKZ757: Port Heiden to Nelson Lagoon from 15 to 60 NM	PKZ783: Seguam Island to Adak Pacific Side from 15 to 75 NM
PKZ758: Nelson Lagoon to Cape Sarichef out to 15 NM	PKZ766: Pribilof Islands Nearshore Waters
PKZ759: Nelson Lagoon to Cape Sarichef from 15 to 70 NM	PKZ764: Kuskokwim Delta from 15 to 80 NM
PKZ770: Cape Sarichef to Nikolski Bering Side out to 15 NM	



### Kodiak Island to Cook Inlet

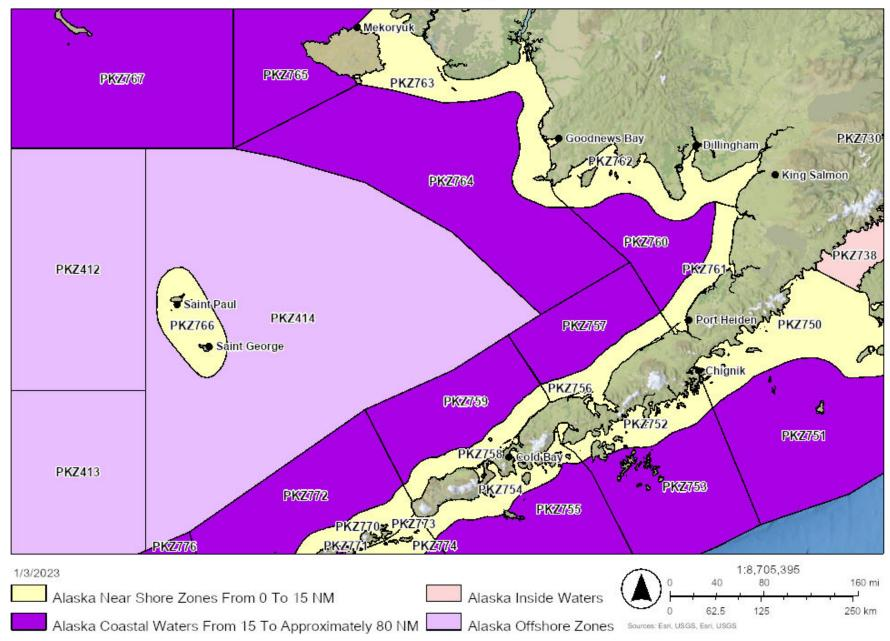




Offshore Marine Forecast Zones	
Eastern Gulf of Alaska Offshore Waters	Western Gulf of Alaska Offshore Waters
PKZ311: Gulf of Alaska North of 57° North and East of 144° West	PKZ351: Gulf of Alaska North of 57° North and West of 144° West
PKZ312: Gulf of Alaska South of 57° North and East of 144° West	PKZ352: Gulf of Alaska South of 57° North, North of 55° North and West of 144° West
Coastal Marine Forecast Zones	
Southeast Alaska Coastal Waters	North Gulf of Alaska Coastal Waters (continued)
PKZ651: Cape Fairweather to Icy Cape out to 15 NM	PKZ736: Chiniak Bay
PKZ671: Cape Fairweather to Icy Cape from 15 to 80 NM	PKZ737: Marmot Bay
PKZ652: Icy Cape to Cape Suckling out to 15 NM	PKZ738: Shelikof Strait
PKZ672: Icy Cape to Cape Suckling from 15 to 80 NM	PKZ740: Cook Inlet North of Kalgin Island
North Gulf of Alaska Coastal Waters	PKZ741: Kachemak Bay
PKZ710: Cape Suckling to Gravel Point out to 15 NM	PKZ742: Cook Inlet Kalgin Island to Point Bede
PKZ711: Gravel Point to Cape Cleare out to 15 NM	Southwest Alaska Coastal Waters and Aleutian Islands
PKZ712: Cape Suckling to Cape Cleare from 15 to 100 NM	PKZ750: South of the AK Peninsula Sitkinak to Castle Cape out to 15 NM
PKZ715: Cape Cleare to Gore Point out to 15 NM	PKZ751: South of the AK Peninsula Sitkinak to Castle Cape from 15 to 100 NM
PKZ716: Cape Cleare to Gore Point from 15 to 75 NM	PKZ752: South of the AK Peninsula Castle Cape to Cape Tolstoi out to 15 NM
PKZ730: West of Barren Islands including Kamishak Bay	PKZ754: South of the AK Peninsula Cape Tolstoi to Cape Sarichef out to 15 NM
PKZ731: Barren Islands East	PKZ761: Bristol Bay from Port Heiden to Cape Chichagof out to 15 NM
PKZ732: Marmot Island to Sitkinak out to 15 NM	PKZ760: Bristol Bay greater than 15 NM
PKZ734: Marmot Island to Sitkinak from 15 to 85 NM	PKZ756: Port Heiden to Nelson Lagoon out to 15 NM
PKZ733: Gore Point to Marmot Island from 15 to 80 NM	PKZ757: Port Heiden to Nelson Lagoon from 15 to 60 NM



## **Bristol Bay**





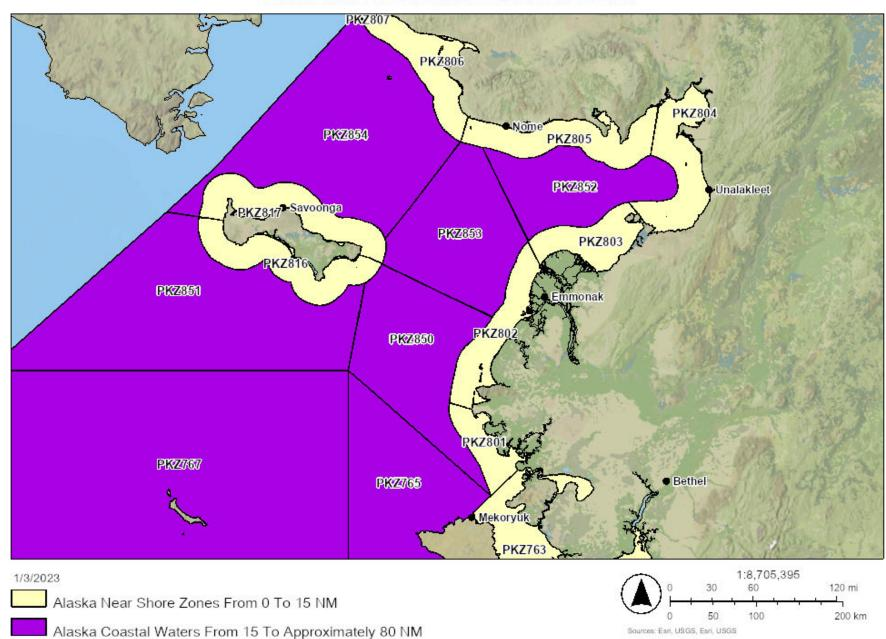
Offshore Marine Forecast Zones	
Bering Sea	
PKZ412: Bering Sea 171° West to 180° and North of 56° North	PKZ414: Bering Sea East of 171° West
PKZ413: Bering Sea 171° West to 180° and South of 56° North	

#### **Coastal Marine Forecast Zones**

North Gulf of Alaska Coastal Waters	Southwest Alaska Coastal Waters and Aleutian Islands (continued)
PKZ738: Shelikof Strait	PKZ758: Nelson Lagoon to Cape Sarichef out to 15 NM
Southwest Alaska Coastal Waters and Aleutian Islands	PKZ759: Nelson Lagoon to Cape Sarichef from 15 to 70 NM
PKZ750: South of the AK Peninsula Sitkinak to Castle Cape out to 15 NM	PKZ770: Cape Sarichef to Nikolski Bering Side out to 15 NM
PKZ751: South of the AK Peninsula Sitkinak to Castle Cape from 15 to 100 NM	PKZ772: Cape Sarichef to Nikolski Bering Side 15 to 85 NM
PKZ752: South of the AK Peninsula Castle Cape to Cape Tolstoi out to 15 NM	PKZ771: Unalaska Bay
PKZ753: South of the AK Peninsula Castle Cape to Cape Tolstoi from 15 to 100 NM	PKZ773: Cape Sarichef to Nikolski Pacific Side out to 15 NM
PKZ754: South of the AK Peninsula Cape Tolstoi to Cape Sarichef out to 15 NM	PKZ774: Cape Sarichef to Nikolski Pacific Side from 15 to 85 NM
PKZ755: South of the AK Peninsula Cape Tolstoi to Cape Sarichef from 15 to 100 NM	PKZ766: Pribilof Islands Nearshore Waters
PKZ761: Bristol Bay from Port Heiden to Cape Chichagof out to 15 NM	PKZ763: Kuskokwim Delta and Etolin Strait out to 15 NM
PKZ762: Bristol Bay from Cape Chichagof to Cape Peirce out to 15 NM	PKZ764: Kuskokwim Delta from 15 to 80 NM
PKZ760: Bristol Bay greater than 15 NM	PKZ765: North and West of Nunivak Island
PKZ756: Port Heiden to Nelson Lagoon out to 15 NM	PKZ767: Saint Matthew Island Waters
PKZ757: Port Heiden to Nelson Lagoon from 15 to 60 NM	



### Saint Lawrence Island to Norton Sound

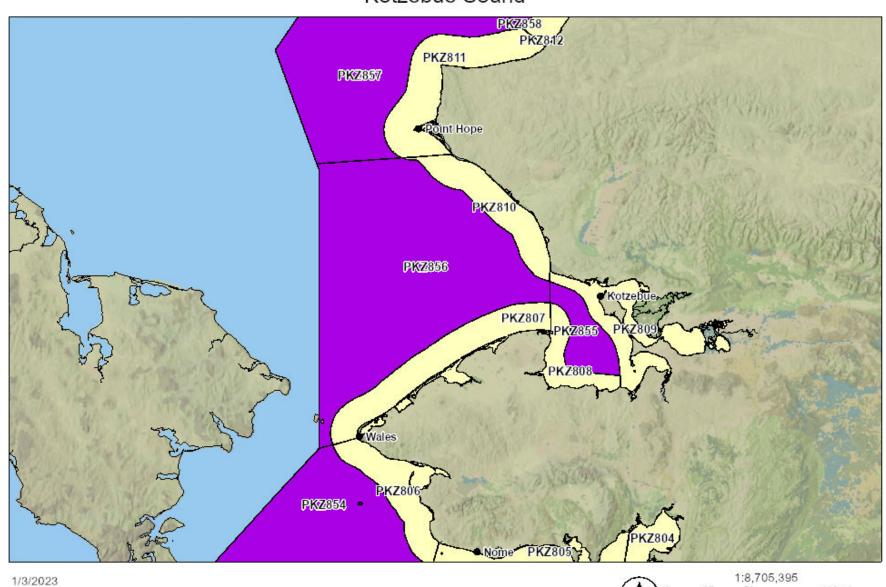




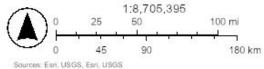
Coastal Marine Forecast Zones	
Southwest Alaska Coastal Waters and Aleutian Islands	Northwest Alaskan Coastal Waters (continued)
PKZ763: Kuskokwim Delta and Etolin Strait out to 15 NM	PKZ850: Etolin Strait to Kwemeluk Pass from 15 to 90 NM
PKZ765: North and West of Nunivak Island	PKZ851: Southwest of Saint Lawrence Island from 15 to 100 NM
PKZ767: Saint Matthew Island Waters	PKZ816: South side of Saint Lawrence Island out to 15 NM
Northwest Alaskan Coastal Waters	PKZ817: North side of Saint Lawrence Island out to 15 NM
PKZ801: Etolin Strait to Dall Point out to 15 NM	PKZ853: Kwemeluk Pass to Kwikpak Pass from 15 to 90 NM
PKZ802: Dall Point to Kwikpak Pass out to 15 NM	PKZ806: Sledge Island to Wales out to 15 NM
PKZ803: Kwikpak Pass to Cape Stephens out to 15 NM	PKZ854: Sledge Island to Wales greater than 15 NM
PKZ804: Cape Stephens to Moses Point out to 15 NM	PKZ807: Wales to Cape Espenberg out to 15 NM
PKZ805: Moses Point to Sledge Island out to 15 NM	PKZ850: Etolin Strait to Kwemeluk Pass from 15 to 90 NM
PKZ852: Norton Sound greater than 15 NM	



### Kotzebue Sound









Coastal Marine Forecast Zones	
Northwest Alaskan Coastal Waters	Northwest Alaskan Coastal Waters (continued)
PKZ804: Cape Stephens to Moses Point out to 15 NM	PKZ810: Cape Krusenstern to Cape Thompson out to 15 NM
PKZ805: Moses Point to Sledge Island out to 15 NM	PKZ856: Wales to Cape Thompson greater than 15 NM
PKZ806: Sledge Island to Wales out to 15 NM	Arctic Coastal Waters
PKZ854: Sledge Island to Wales greater than 15 NM	PKZ811: Cape Thompson to Cape Beaufort out to 15 NM
PKZ807: Wales to Cape Espenberg out to 15 NM	PKZ857: Cape Thompson to Cape Beaufort from 15 to 85 NM
PKZ808: Cape Espenberg to Motherwood Point out to 10 NM	PKZ812: Cape Beaufort to Point Franklin out to 15 NM
PKZ809: Motherwood Point to Cape Krusenstern out to 10 NM	PKZ858: Cape Beaufort to Point Franklin from 15 to 85 NM
PKZ855: Kotzebue Sound greater than 10 NM	