19

Total ICS-209 Wildfires in New Mexico

First ignition May 3rd

85,207

Total acres burned in New Mexico

17,569

Largest Fire by Acres Burned



South Fork Fire Images courtesy Kerry Jones

Indios Fire

Images courtesy InciWeb



fires 1,000 acres or larger across northern and central New Mexico:

Notable fires:

- South Fork
- Salt
- Antone
- Indios

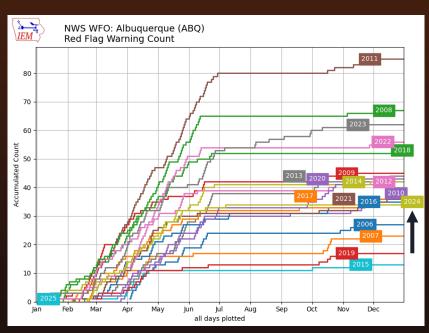


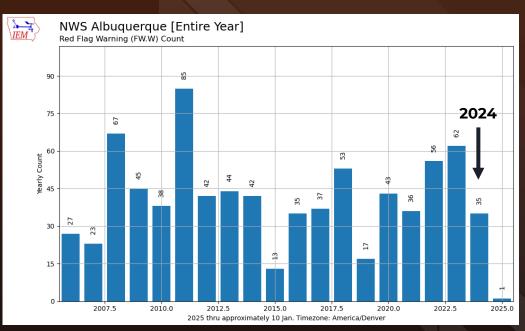




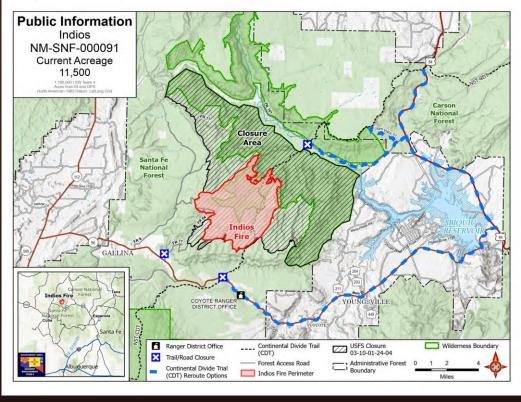
Red Flag Warning Product Count:

- o 35 Red Flag Warning events were issued for during 2024 at NWS Albuquerque
- o The average seasonal Red Flag Warning event count is 42 dating back to 2006











Location: West of Abiquiu Lake & North of Coyote

Start: May 19, 2024 Total Acreage: 11,500

Impacts: Primarily to air quality. No burn scar flooding was reported in 2024.





Location: Northwest of Old Horse Springs

Start: June 7, 2024 Total Acreage: 12,397

Impacts: Primarily to air quality. Burn scar

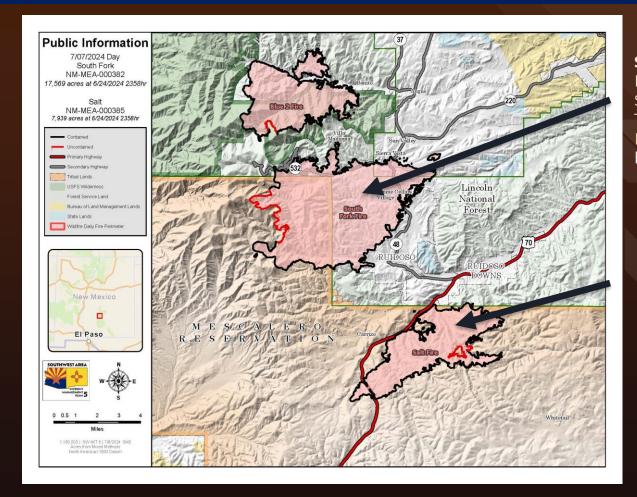
flooding impacts unknown.

All images courtesy InciWeb









South Fork

Location: Ruidoso Start: June 17, 2024 Total Acreage: 17,569

Impacts: Major property loss and

burn scar flash flooding.

Salt Fire

Location: Ruidoso Start: June 17, 2024 Total Acreage: 7,939

Impacts: Major flash flooding.

Resources

Questions?: sr-abq.webmaster@noaa.gov

SWCC: https://gacc.nifc.gov/swcc/

NWS: https://www.weather.gov/fire

NWS Albuquerque: https://www.weather.gov/abq

NWS El Paso: https://www.weather.gov/epz

NWS Albuquerque Facebook & NWS El Paso Facebook

@NWSAlbuquerque @NWSElPaso #nmwx #nmfire