



Austin/San Antonio Weather Forecast Office WEATHER EVENT SUMMARY

January 2021 Snow Event South Central Texas

10 January 2021



Courtesy: @tornadotrackers



South Central Texas Snow Event January 10, 2021

Event Summary

Overview

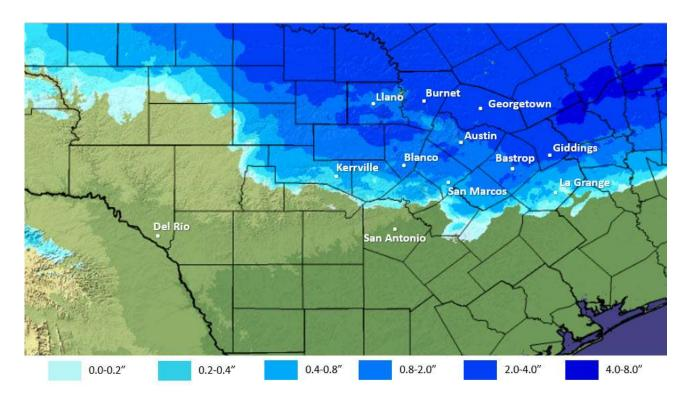
A strong cold front moved through South-Central Texas during the afternoon hours of Wednesday January 6th. Strong northwest flow in the upper levels of the atmosphere after the 6th persisted for several days allowing the cold air mass to remain in place ahead of the impending snow on January 10th. On January 9th, an upper level low was strengthening over the mountainous west and this system ended up moving through North Texas on the 10th. Ahead of this system, winds just above the surface returned from the south, and led to an increase of lift to support precipitation production.

As the upper level low approached the area during the morning hours of the 10th, it forced colder air around 3-6 kft above the surface to move south. With cold air in place at the surface, once this subfreezing layer began to move into South-Central Texas, a transition from rain to snow quickly began in the northern Hill Country around 7-8 AM. The rain/snow transition line moved to the southeast throughout the morning and early afternoon hours before stopping as it reached a Leakey to north San Antonio to Schulenburg line. Precipitation ended from southwest to northeast across the area in the early evening hours on the 10th.

Many locations in South-Central Texas saw a decent snowfall for this area, with up to 3 inches of snow was reported in Travis, Lee, Bastrop, and Llano County and up to 4-6 inches reported in Williamson and Llano County. While surface temperatures were cold enough for snow, temperatures actually hovered around 33-34 degrees while the snow was falling. This led to minimal issues on area roadways with only a small number of traffic accidents reported during the event.



Snowfall Map

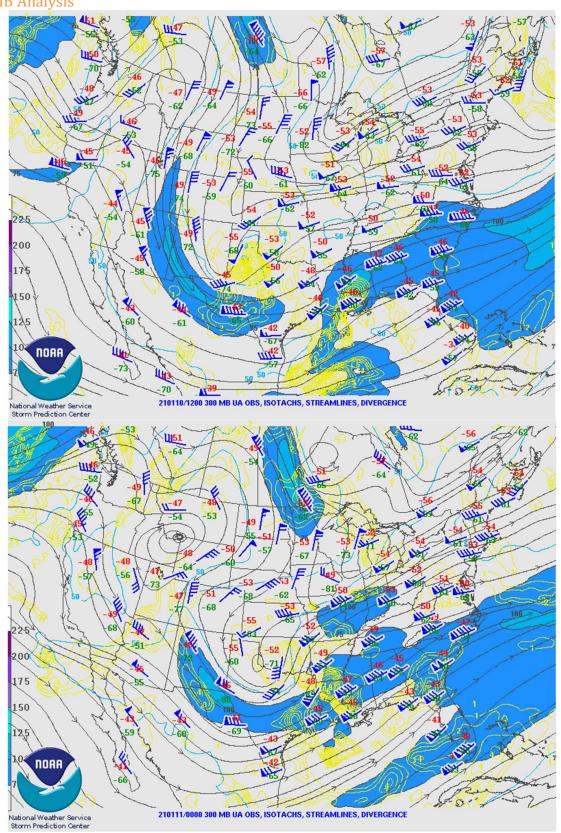




Upper Air Analysis

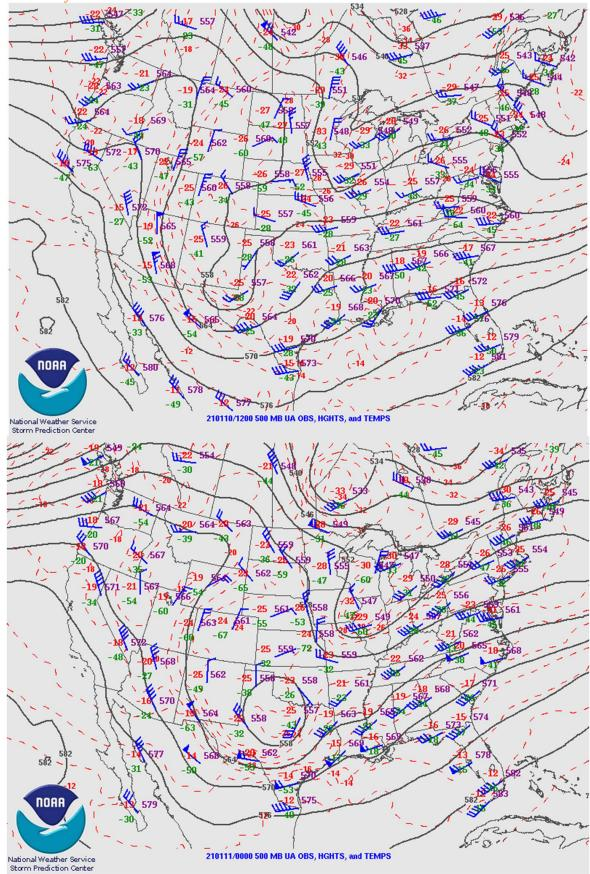
Upper Air Charts for 6AM CST Jan 10th and 6PM CST Dec 11th

300 MB Analysis

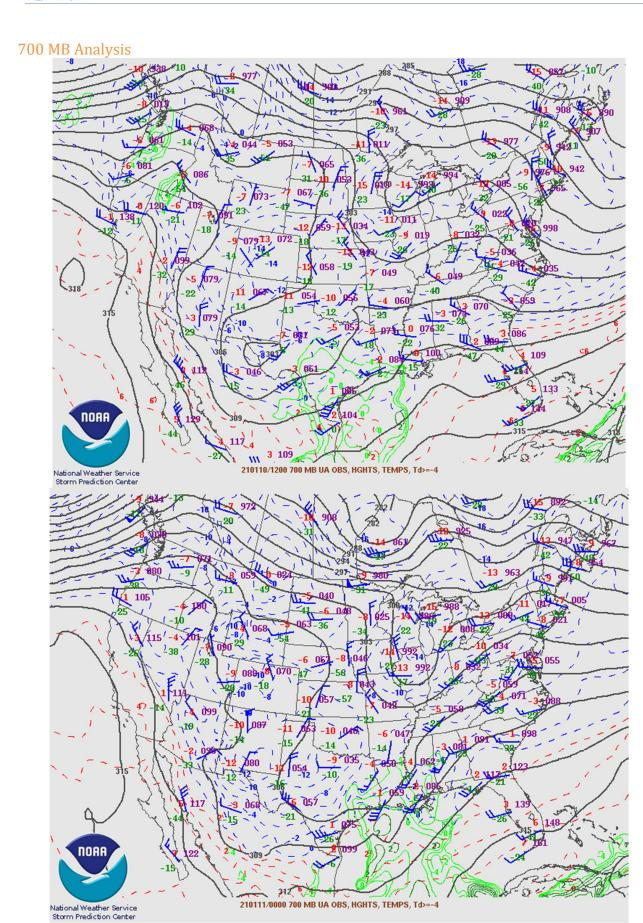




500 MB Analysis

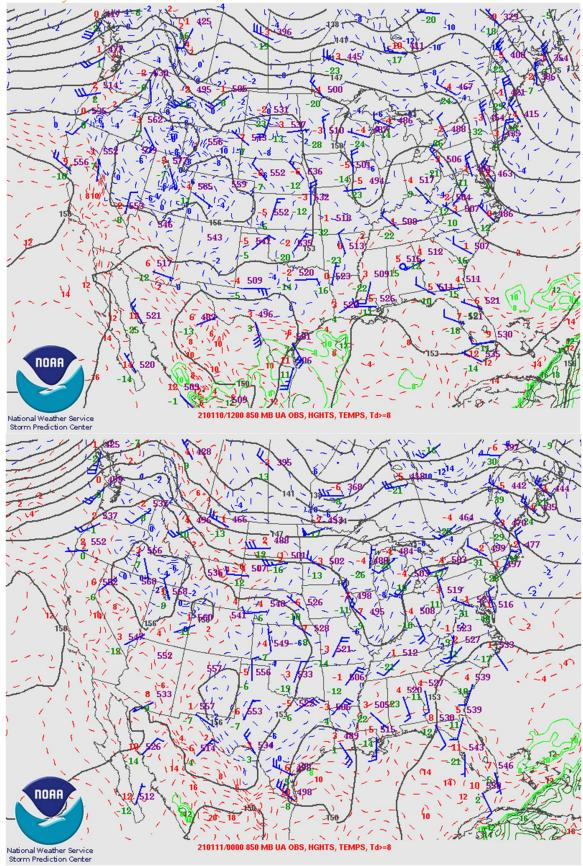






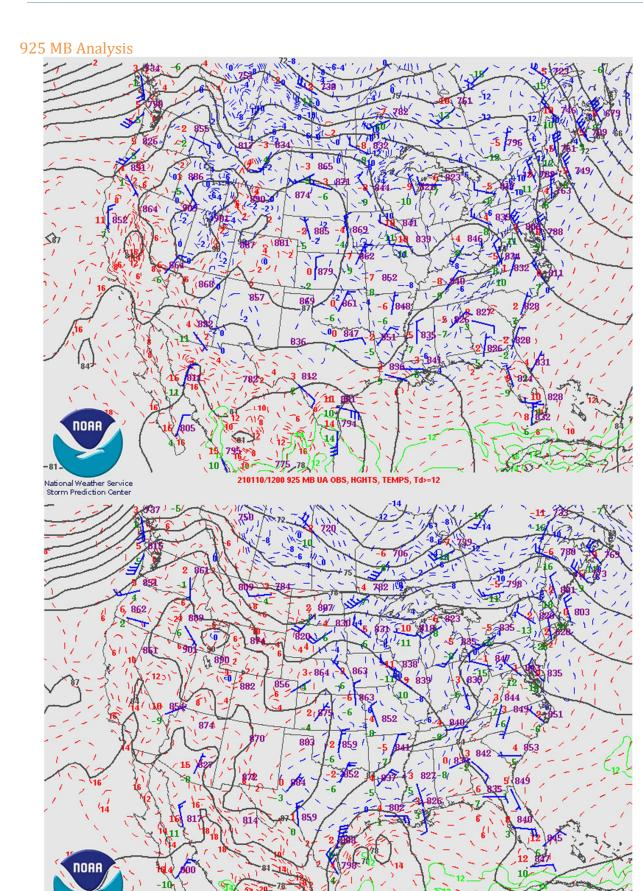








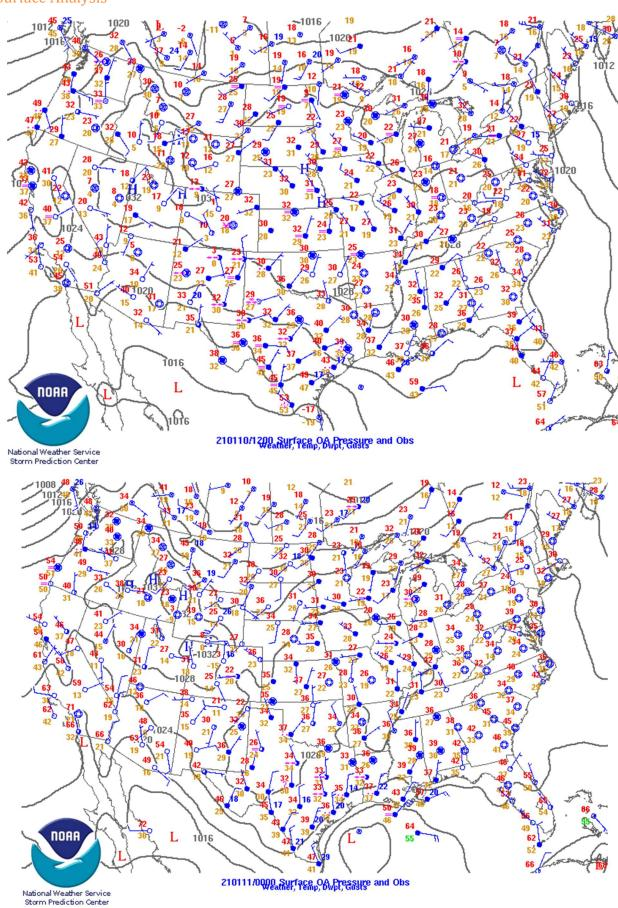
National Weather Service Storm Prediction Center



210111/0000 925 MB UA OBS, HGHTS, TEMPS, Td>=12




Surface Analysis

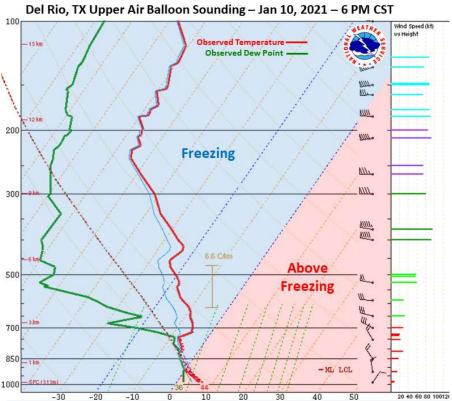




Soundings for 6PM CST Dec 7th and 6AM CST Dec 8th


Del Rio

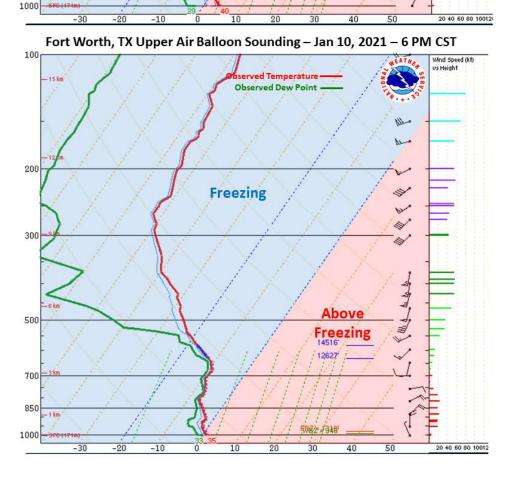






Fort Worth







Snowfall Reports

Public Information Statement

NATIONAL WEATHER SERVICE AUSTIN/SAN ANTONIO TX 941 AM CST MON JAN 11 2021

...SNOWFALL REPORTS...

LOCATION	AMOUNT	TIME/DATE	PROVIDER
TEXAS			
BASTROP COUNTY			
PAIGE 7.5 NNW	3.0 IN	0700 AM 01/11	COCORAHS
ELGIN 3.8 ENE	2.8 IN	0700 AM 01/11	COCORAHS
BASTROP 2.2 WNW	2.3 IN	0600 AM 01/11	COCORAHS
PAIGE 3.2 SW	2.1 IN	0800 AM 01/11	COCORAHS
BASTROP 6.5 W	2.0 IN	0700 AM 01/11	COCORAHS
DALE 7.6 N	1.8 IN	0700 AM 01/11	COCORAHS
BASTROP 5.8 NE	1.8 IN	0800 AM 01/11	COCORAHS
WYLDWOOD 8.3 SSW	1.6 IN	0730 AM 01/11	COCORAHS
BASTROP 0.8 WSW	1.0 IN	0700 AM 01/11	COCORAHS
BEXAR COUNTY			
	О 2 ТМ	0700 AM 01/11	COCODAHC
LIVE OAR 4.0 WNW	0.5 IN	0/00 AM 01/11	COCORARS
BLANCO COUNTY			
SPICEWOOD 3.2 S	2.5 IN	0700 AM 01/11	COCORAHS
CYPRESS MILLS 3.1 SE	1.5 IN		
BURNET COUNTY			
	4.0 IN	0700 AM 01/11	COCORAHS
BERTRAM 9.4 NE	3.0 IN	0700 AM 01/11	COCORAHS
BURNET	2.0 IN		COOP
SPICEWOOD 4.4 NW	1.5 IN	0730 AM 01/11	COCORAHS
CALDWELL COUNTY			
	0 2 TN	0700 AM 01/11	COCORAHS
LOCKHART 8.4 ESE		0700 AM 01/11	
Eccumina o. 1 Ecc	0.2 11	0700 711 01711	COCOITINO
COMAL COUNTY			
BULVERDE 1.3 NNE	0.5 IN	0700 AM 01/11	COCORAHS
NEW BRAUNFELS 5.9 NW	0.5 IN	0700 AM 01/11	COCORAHS
NEW BRAUNFELS 2.3 NE	0.4 IN	0800 AM 01/11	COCORAHS
NEW BRAUNFELS 5.6 WNW	0.3 IN	0700 AM 01/11	COCORAHS
NEW BRAUNFELS 3.1 WNW	0.2 IN	0600 AM 01/11	COCORAHS
GILLESPIE COUNTY	0 5	0.000 0.1/11	
FREDERICKSBURG 11.4 NE	2.5 IN	0600 AM 01/11	COCORAHS
GUADALUPE COUNTY			
NEW BRAUNFELS 3.3 S	0.1 IN	0800 AM 01/11	COCORAHS



WIMBERLEY 3.6 ENE WIMBERLEY 2.1 SSE SAN MARCOS 3.7 N DRIFTWOOD 1.8 NNE SAN MARCOS 5.5 NNW	1.5 IN 1.5 IN	0700 AM 01/11 0530 PM 01/10 0700 AM 01/11 0750 AM 01/11 0700 AM 01/11 0230 PM 01/10 0800 AM 01/11	COCORAHS COCORAHS COCORAHS COCORAHS COCORAHS COCORAHS
BOERNE 4.1 NNE BOERNE 1.2 E BOERNE 6.5 N	1.0 IN 1.0 IN 1.0 IN 1.0 IN 0.8 IN	0800 AM 01/11 0700 AM 01/11	COCORAHS COCORAHS
KERR COUNTY KERRVILLE 1.1 SSW	1.5 IN	0700 AM 01/11	COCORAHS
	1.5 IN	0600 AM 01/11 0800 AM 01/11 0700 AM 01/11	COOP
PFLUGERVILLE 0.5 N 2.6 SW JOLLYVILLE	4.0 IN 3.8 IN 2.5 IN 2.5 IN 2.4 IN 2.0 IN 2.0 IN	0430 AM 01/11 0700 AM 01/11 0800 AM 01/11 0700 AM 01/11 0700 AM 01/11 0700 AM 01/11 0700 AM 01/11 0700 AM 01/11 0900 AM 01/11 0800 AM 01/11 0700 AM 01/11	COCORAHS COCORAHS COCORAHS COOP COCORAHS COCORAHS
WILLIAMSON COUNTY ROUND ROCK 1.6 WSW LEANDER 1.7 NNW COUPLAND 6.5 ESE ANDICE 1.6 SW GEORGETOWN 5.9 NNW GEORGETOWN 5.3 NNW GEORGETOWN 6.7 NNW GEORGETOWN 6.7 NNW GEORGETOWN 6.5 NNW ROUND ROCK 3.7 E LIBERTY HILL 1.2 N	4.5 IN 4.0 IN 3.5 IN 3.5 IN 3.2 IN 3.0 IN 2.9 IN 2.9 IN 2.7 IN 2.1 IN 1.2 IN	0700 AM 01/11 0700 AM 01/11 0600 AM 01/11 0725 AM 01/11 0700 AM 01/11 0700 AM 01/11 0420 PM 01/10 0900 AM 01/11 0700 AM 01/11 0700 AM 01/11	COCORAHS



Snow Photos

Photos from the Austin/San Antonio Weather Forecast Office on the morning of December 8, 2017:































