



# Austin/San Antonio Weather Forecast Office WEATHER EVENT SUMMARY

## 2015 Memorial Day Weekend Tornadoes

23 – 25 May 2015

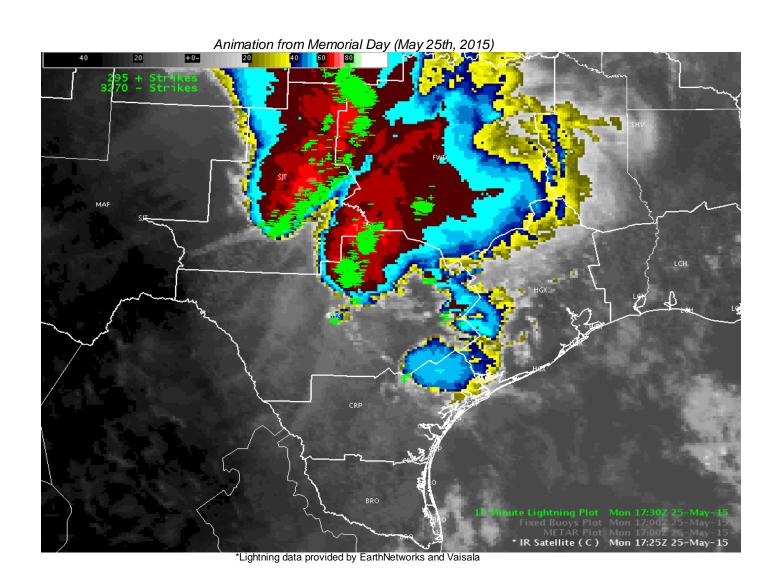


A multi-day episode of storms producing catastrophic Flash Flooding as well as many weak tornadoes affected South Central Texas beginning Saturday May 23rd, occurring again on Monday May 25th (Memorial Day) and yet again on Wednesday May 27th.



# **Memorial Day Weekend Tornadoes**

23 - 25 MAY 2015





#### **EVENT SUMMARY**

|    | Tornado Statistics for May 23, 2015           |        |            |                |              |                   |          |  |  |  |  |  |
|----|---|--------|------------|----------------|--------------|-------------------|----------|--|--|--|--|--|
| #  | Counties                                      | Rating | Time (CST) | Length (miles) | Width        | <b>Fatalities</b> | Injuries |  |  |  |  |  |
| 1  | Travis (Austin - Braker Lane)                 | EF1    | 939 PM     | 0.6            | 250<br>yards | 0                 | 0        |  |  |  |  |  |
| 2  | Williamson (Gabriels Overlook - Liberty Hill) |        | 947 PM     | 0.5            | 150<br>yards | 0                 | 0        |  |  |  |  |  |
| 3  | Hays (Dripping Springs)                       | EF0    | 853 PM     | 5.8            | 100<br>yards | 0                 | 0        |  |  |  |  |  |
| 4  | Bexar (Balcones Heights)                      | EF1    | 816 PM     | 0.4            | 150<br>yards | 0                 | 0        |  |  |  |  |  |
| 5  | Williamson (Liberty Hill)                     | EF1    | 922 PM     | 3.1            | 200<br>yards | 0                 | 0        |  |  |  |  |  |
| 6  | Williamson (Brizendine Road)                  | EF0    | 947 PM     | 0.25           | 50 yards     | 0                 | 0        |  |  |  |  |  |
| 7  | Travis (Nameless Road)                        | EF1    | 858 PM     | 1.3            | 200<br>yards | 0                 | 0        |  |  |  |  |  |
| 8  | Travis (Indian Springs)                       | EF0    | 937 PM     | 1.2            | 125<br>yards | 0                 | 0        |  |  |  |  |  |
| 9  | Travis (Shady Hollow)                         | EF0    | 911 PM     | 2.5            | 200<br>yards | 0                 | 0        |  |  |  |  |  |
| 10 | Bastrop (River Crossing)                      | EF1    | 943 PM     | 0.8            | 200<br>yards | 0                 | 0        |  |  |  |  |  |
|    | Repo  | orts & | Outlook    | s              |              |                   |          |  |  |  |  |  |
|    | SPC Storm Reports SP                          | C Day  | 1 Outlook  |                | SPC Event    | Archive           |          |  |  |  |  |  |

| Tornado Statistics for May 25, 2015 |                            |        |             |                |           |             |          |  |  |  |  |
|-------------------------------------|----------------------------|--------|-------------|----------------|-----------|-------------|----------|--|--|--|--|
| #                                   | Counties                   | Rating | Time (CST)  | Length (miles) | Width     | Fatalities  | Injuries |  |  |  |  |
| 1                                   | Bastrop (Cedar Creek)      | EF1    | 424 PM      | 3              | 1/4 mile  | 0           | 1        |  |  |  |  |
| 2                                   | Wilson (Floresville)       | EF0    | 610 PM      | 1              | 50 yards  | 0           | 0        |  |  |  |  |
| 3                                   | Wilson (Pandora)           | EF0    | 657 PM      | 1.75           | 150 yards | 0           | 0        |  |  |  |  |
| 4                                   | Gillespie (Fredericksburg) | EF1    | 1233 PM     | 2.4            | 100 yards | 0           | 0        |  |  |  |  |
| 5                                   | Blanco (Sandy)             | EF0    | 104 PM      | 4.9            | 200 yards | 0           | 0        |  |  |  |  |
| 6                                   | Fayette (Swiss Alp)        | EF1    | 616 PM      | 4              | 100 yards | 0           | 0        |  |  |  |  |
| 7                                   | Williamson (Wood Ranch)    | EF1    | 245 PM      | 0.33           | 100 yards | 0           | 0        |  |  |  |  |
|                                     |                            | Re     | ports & O   | utlooks        |           |             |          |  |  |  |  |
|                                     | SPC Storm Reports          |        | SPC Day 1 O | utlook         | SPC Ev    | ent Archive |          |  |  |  |  |



### **EF SCALE**

| EF Rating | Wind Speeds | Expec  | ted Damage |
|-----------|-------------|--|------------|
| EF-0      | 65-85 mph   | 'Minor' damage: shingles blown off or parts of a<br>roof peeled off, damage to gutters/siding,<br>branches broken off trees, shallow rooted trees<br>toppled.  |            |
| EF-1      | 86-110 mph  | 'Moderate' damage: more significant roof<br>damage, windows broken, exterior doors<br>damaged or lost, mobile homes overturned or<br>badly damaged.  |            |
| EF-2      | 111-135 mph | 'Considerable' damage: roofs torn off well<br>constructed homes, homes shifted off their<br>foundation, mobile homes completely<br>destroyed, large trees snapped or uprooted,<br>cars can be tossed.  |            |
| EF-3      | 136-165 mph | 'Severe' damage: entire stories of well<br>constructed homes destroyed, significant<br>damage done to large buildings, homes with<br>weak foundations can be blown away, trees<br>begin to lose their bark.  |            |
| EF-4      | 166-200 mph | 'Extreme' damage: Well constructed homes are<br>leveled, cars are thrown significant distances,<br>top story exterior walls of masonry buildings<br>would likely collapse.   |            |
| EF-5      | > 200 mph   | 'Massive/incredible' damage: Well constructed<br>homes are swept away, steel-reinforced<br>concrete structures are critically damaged,<br>high-rise buildings sustain severe structural<br>damage, trees are usually completely debarked,<br>stripped of branches and snapped. |            |

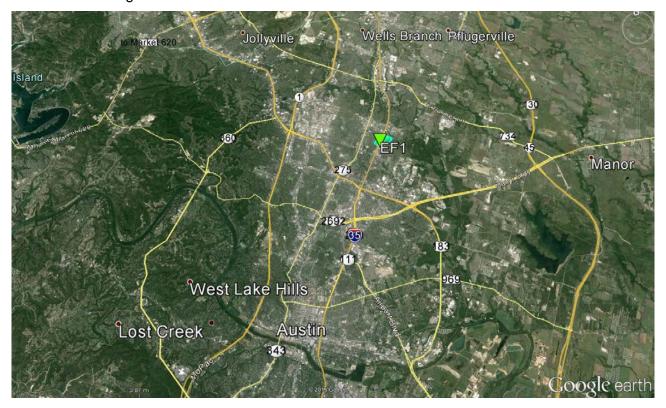


#### INDIVIDUAL BREAKDOWN

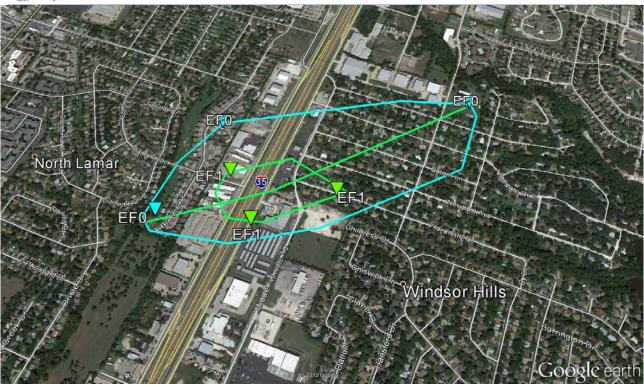
#### **Saturday, May 23, 2015**

| Austin Tornado Near Braker Lane (Travis County) |           |           |                  |                  |        |         |                   |          |  |  |
|---|-----------|-----------|------------------|------------------|--------|---------|-------------------|----------|--|--|
| # Rating  | Max Winds | Time      | Start            | End              | Length | Width   | <b>Fatalities</b> | Injuries |  |  |
| 1 <b>EF1</b>                                    | 95 MPH    | 2139-2142 | 30.3650/-97.6850 | 30.3660/-97.6750 | 0.6 mi | 250 yds | 0                 | 0        |  |  |

A NWS survey team concluded a tornado touched down on the west side of Interstate 35 in Austin near Brownie Drive and Diamondback Trail. The tornado peeled back a sheet metal roof to a business on the west side of interstate 35 and demolished a stone brick sign. The tornado also caused damage to roofing shingles...snapped large tree limbs and tossed a garbage dumpster at an apartment complex near Hardin court. The tornado moved east-northeast...crossing Interstate 35...where it caused significant damage to the second floor of a storage facility. The metal roof and walls were collapsed in on the southwest side of the storage facility. Ten small moving trailers were lifted and tossed in various directions...with two tossed back across to the west side of Interstate 35. Several power poles were blown over along the access roads of interstate 35. The tornado continued east-northeast through the Windsor Hills Subdivision...snapping numerous large tree limbs throughout the subdivision. Peak winds were estimated to be around 90-95 mph near the businesses along interstate 35.





















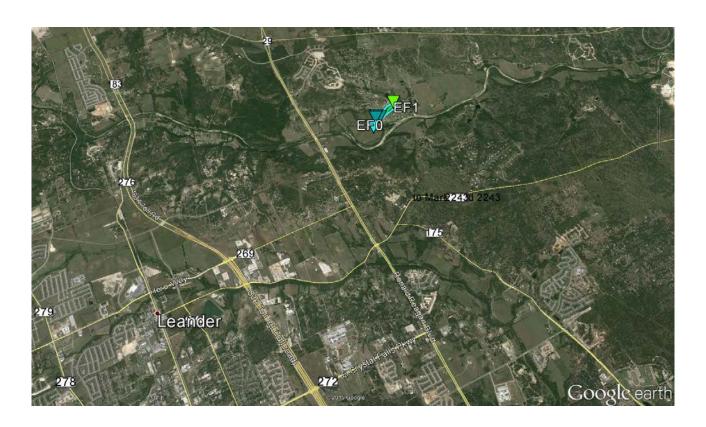




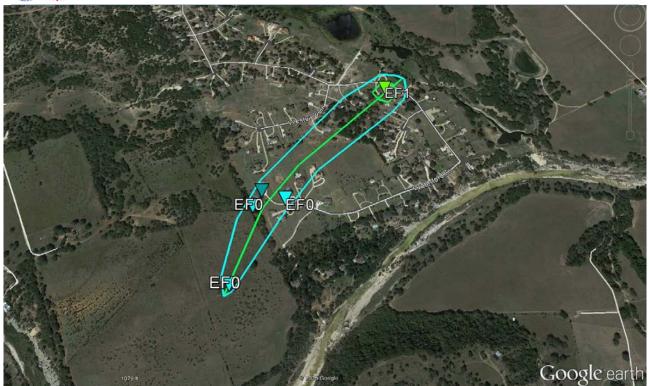



Gabriels Overlook Tornado near Liberty Hill (Williamson County) # Rating | Max Winds Time Start End Length Width **Fatalities** Injuries 2 **EF1** 100 MPH 2147-2150 30.6110/-97.8050 30.6170/-97.7990 0.5 mi 150 yds

A NWS storm survey team concluded a tornado touched down in the Gabriels Overlook Subdivision in Williamson County, roughly four miles northeast of Leander. The tornado snapped large tree limbs through its path length. The tornado also caused damage to two homes...with roof decking on the corner of one home removed...and over half the roof decking on the second home completely removed. Two large storage sheds were are also picked up and moved 20 yards. Peak winds were estimated to be around 95-100 mph, where the most significant damage occurred to the second home.

















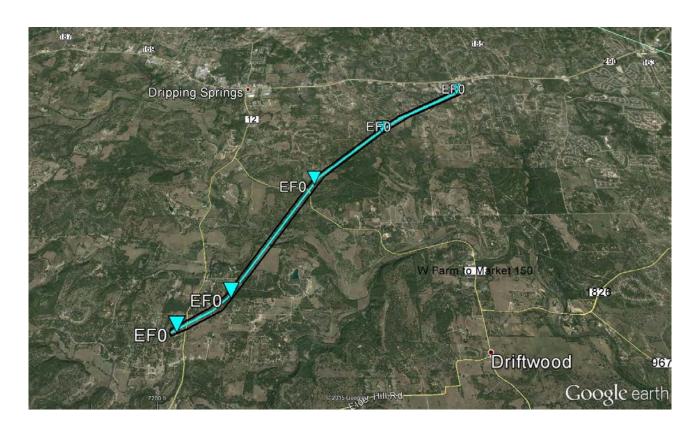







| <b>Drippin</b> | Dripping Springs Tornado (Hays County) |           |                  |                  |        |         |                   |          |  |  |  |
|----------------|--|-----------|------------------|------------------|--------|---------|-------------------|----------|--|--|--|
| # Rating       | Max Winds                              | Time      | Start            | End              | Length | Width   | <b>Fatalities</b> | Injuries |  |  |  |
| 1 <b>EF0</b>   | 85 MPH                                 | 2053-2100 | 30.1269/-98.0909 | 30.1903/-98.0295 | 5.8 mi | 100 yds | 0                 | 0        |  |  |  |

The NWS Storm Survey found a tornado initially touched down near the intersection of Ranch Road 12 and KC Memory Lane. The tornado traveled to the northeast and crossed FM-150 at Wood Springs. The tornado then crossed E. Creek Drive and lifted before crossing highway 290. The damage was primarily to trees...but about 15 homes suffered minor damage.











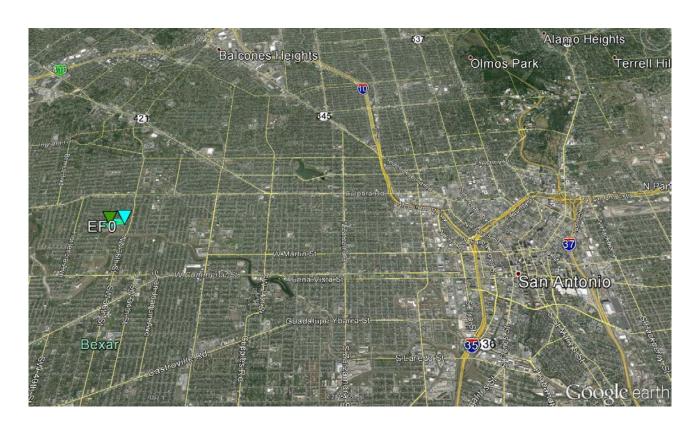




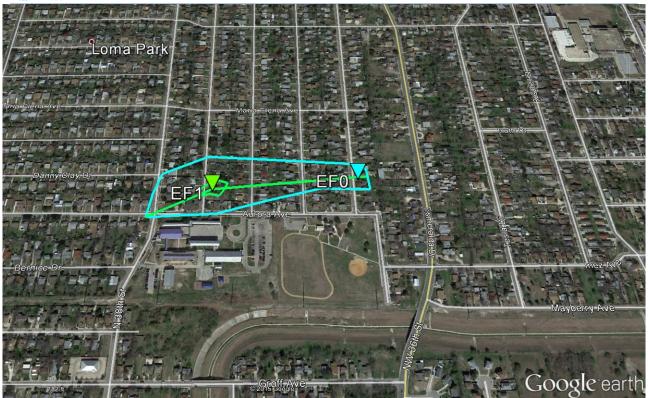



| <b>Balcon</b> | Balcones Heights Tornado (Bexar County) |           |                  |                  |        |         |                   |          |  |  |  |
|---------------|---|-----------|------------------|------------------|--------|---------|-------------------|----------|--|--|--|
| # Rating      | Max Winds                               | Time      | Start            | End              | Length | Width   | <b>Fatalities</b> | Injuries |  |  |  |
| 1 <b>EF1</b>  | 100 MPH                                 | 2016-2017 | 29.4430/-98.5750 | 29.4434/-98.5750 | 0.4 mi | 150 yds | 0                 | 0        |  |  |  |

The NWS Survey Team concluded a tornado touched down near the intersection of Maria Elena Avenue and NW 38th Street. The tornado traveled a couple of blocks before lifting near NW 36th Street. Damage was primarily to trees, but one house on Woley Drive did suffer major roof damage and several nearby houses suffered minor damage mainly to roofs and vehicles. Another home on Woley Drive was reported to have had a carport roof removed and displaced two blocks to the north onto the same street near Culebra Road.





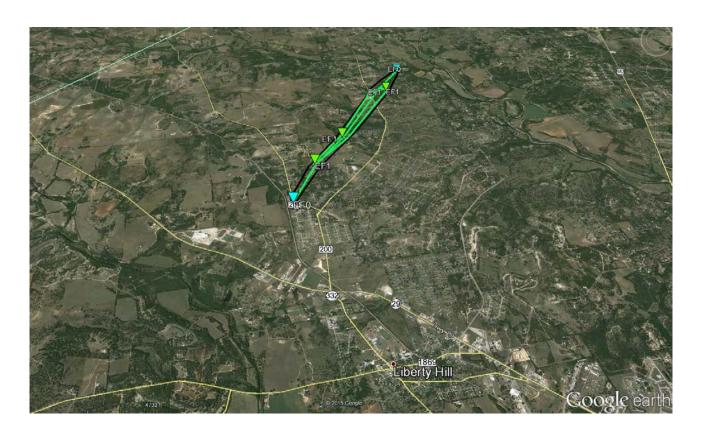






| Liberty      | Liberty Hill Tornado (Williamson County) |           |                  |                  |        |         |                   |          |  |  |  |
|--------------|--|-----------|------------------|------------------|--------|---------|-------------------|----------|--|--|--|
| # Rating     | Max Winds                                | Time      | Start            | End              | Length | Width   | <b>Fatalities</b> | Injuries |  |  |  |
| 1 <b>EF1</b> | 100 MPH                                  | 2122-2134 | 30.6909/-97.9411 | 30.7338/-97.9272 | 3.1 mi | 200 yds | 0                 | 0        |  |  |  |

The NWS Survey Team found an EF1 tornado initially touched down near County Road 201 just west of County Road 200. The tornado traveled to the north-northeast through the Indian Oaks and Carriage Oaks subdivisions before crossing County Road 200 and lifting near East Bear Creek Road. Damage was primarily to large oak trees, but about 7 to 10 homes suffered damage mainly to roofs. The most substantial damage was a complete loss of a chimney. Also, a barn lost part of its roof.

















| Brizeno      | Brizendine Road (Williamson County) |           |                  |                  |         |        |                   |          |  |  |  |
|--------------|-------------------------------------|-----------|------------------|------------------|---------|--------|-------------------|----------|--|--|--|
| # Rating     | Max Winds                           | Time      | Start            | End              | Length  | Width  | <b>Fatalities</b> | Injuries |  |  |  |
| 1 <b>EF0</b> | 85 MPH                              | 2147-2147 | 30.7665/-97.9250 | 30.7702/-97.9255 | 0.25 mi | 50 yds | 0                 | 0        |  |  |  |

The NWS Damage Survey Team concluded that a weak and brief EF0 tornado touched down near the end of Brizendine Road in far northwest Williamson County. Minor roof damage was observed along with tree damage.











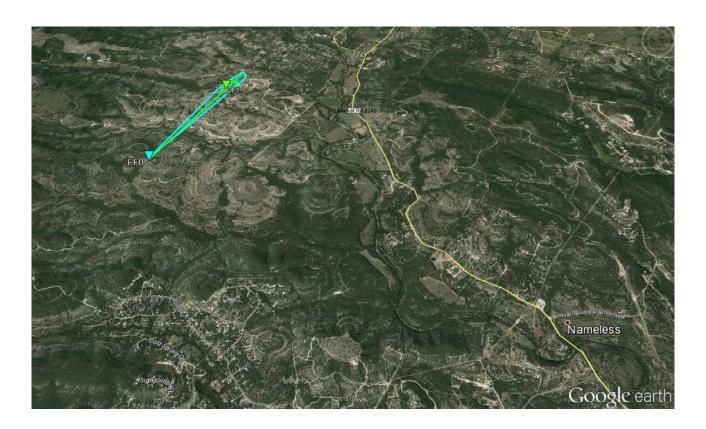







| Sunset       | Sunset Ranch/Nameless Road Tornado (Travis County) |           |                  |                  |        |         |                   |          |  |  |  |
|--------------|--|-----------|------------------|------------------|--------|---------|-------------------|----------|--|--|--|
| # Rating     | Max Winds  | Time      | Start            | End              | Length | Width   | <b>Fatalities</b> | Injuries |  |  |  |
| 1 <b>EF1</b> | 105 MPH  | 2058-2100 | 30.5465/-97.9708 | 30.5637/-97.9624 | 1.3 mi | 200 yds | 0                 | 0        |  |  |  |

The NWS Damage Survey Team confirmed an EF1 tornado touched down on the Sunset Ranch in northwest Travis County. The tornado produced tree damage across the ranch and hit a residence which sustained roof damage along with damage to exterior of the residence as the front and back porches were destroyed. The tornado appears to have dissipated shortly after hitting the residence.











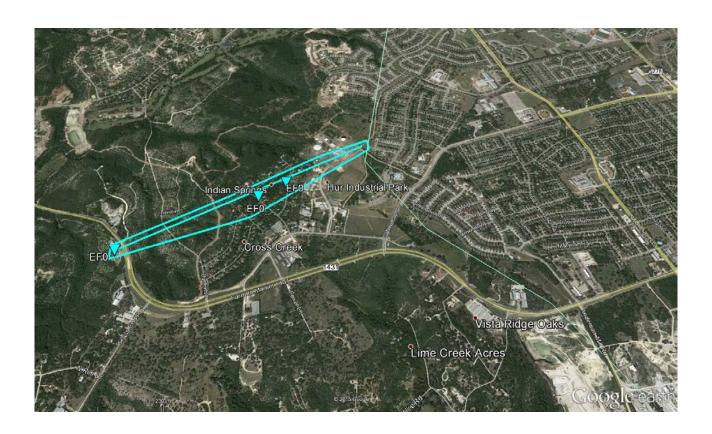






| Indian Springs [FM 1431] Tornado (Travis County) |           |           |                  |                  |        |         |                   |          |  |  |
|--|-----------|-----------|------------------|------------------|--------|---------|-------------------|----------|--|--|
| # Rating   | Max Winds | Time      | Start            | End              | Length | Width   | <b>Fatalities</b> | Injuries |  |  |
| 1 <b>EF0</b>                                     | 85 MPH    | 2137-2138 | 30.5155/-97.8883 | 30.5241/-97.8716 | 1.2 mi | 125 yds | 0                 | 0        |  |  |

The NWS Survey Team found evidence of a weak EF0 tornado that initially touched down near FM 1431 and produced damage at a school. The tornado traveled northeast and caused considerable tree damage in the Indian Hills subdivision before dissipating right near the Williamson County line. Other wind damage was observed near New Hope Drive but could not conclusively be associated with this tornado path.











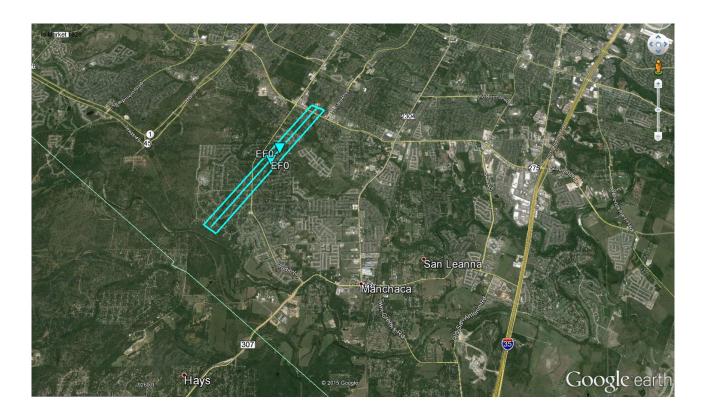






| Shady        | Hollow To | rnado (T  | ravis County)    |                  |        |         |            |          |
|--------------|-----------|-----------|------------------|------------------|--------|---------|------------|----------|
| # Rating     | Max Winds | Time      | Start            | End              | Length | Width   | Fatalities | Injuries |
| 1 <b>EF0</b> | 85 MPH    | 2111-2113 | 30.1533/-97.8694 | 30.1824/-97.8443 | 2.5 mi | 200 yds | 0          | 0        |

The NWS Storm Survey Team found evidence that an EF0 tornado went through the Shady Hollow area off Brodie Lane in South Austin. Numerous streets had significant tree damage along with some minor roof damage to some homes. The tornado moved northeast and appears to have dissipated near West Slaughter Lane. Wind damage was reported further northeast into the city of Austin but this damage could not conclusively be associated with this tornado path.











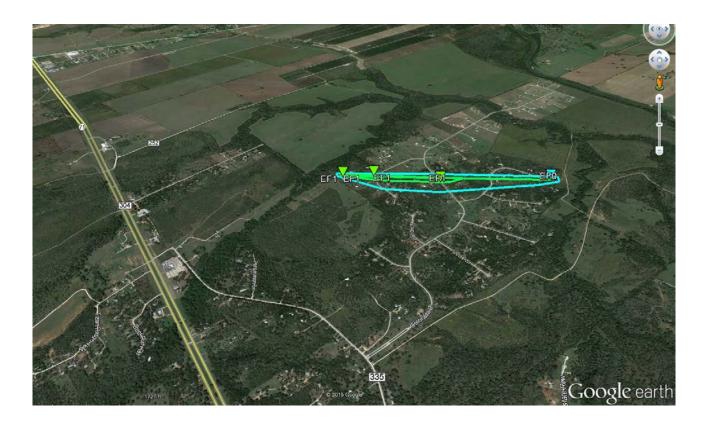






| River C      | Crossing T | ornado (  | Bastrop Coun     | ity)             |        |         |            |          |
|--------------|------------|-----------|------------------|------------------|--------|---------|------------|----------|
| # Rating     | Max Winds  | Time      | Start            | End              | Length | Width   | Fatalities | Injuries |
| 1 <b>EF1</b> | 95 MPH     | 2143-2144 | 30.1692/-97.4940 | 30.1734/-97.4813 | 0.8 mi | 200 yds | 0          | 0        |

The NWS Survey Team concluded an EF1 tornado touched down around Frio Court in the River Crossing subdivision producing tree and roof damage at a residence. The tornado moved east-northeast and crossed several streets in the subdivision. Several trees were uprooted and large oak trees suffered substantial damage.













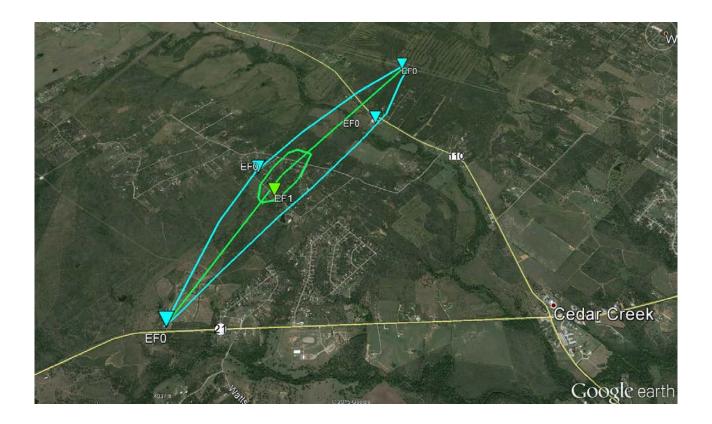




## Monday, May 25, 2015 (Memorial Day)

| Cedar        | Creek Torr | ado (Ba   | strop County)    |                  |        |         |                   |          |
|--------------|------------|-----------|------------------|------------------|--------|---------|-------------------|----------|
| # Rating     | Max Winds  | Time      | Start            | End              | Length | Width   | <b>Fatalities</b> | Injuries |
| 1 <b>EF1</b> | 105 MPH    | 1624-1633 | 30.0850/-97.5420 | 30.1230/-97.5160 | 3.0 mi | 0.25 mi | 0                 | 1        |

The NWS Storm Survey Team concluded a tornado touched down just west of Cedar Creek in Bastrop County. The tornado snapped and uprooted many trees. Twelve homes along the path of the tornado were damaged...with barns and a large greenhouse destroyed.











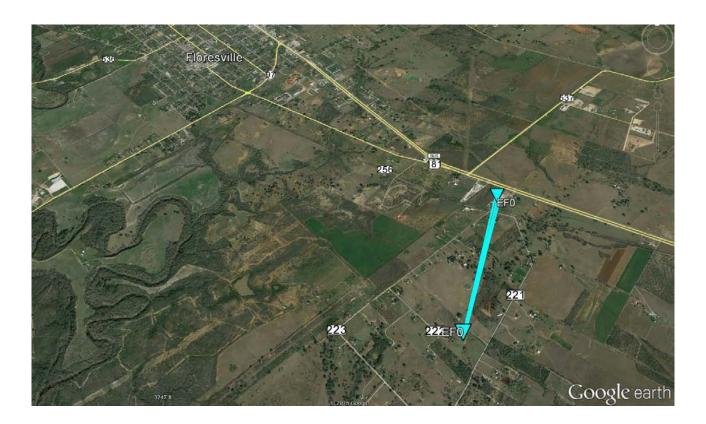






| Flores       | ville Tornac | do (Wilso | on County)       |                  |        |        |            |          |
|--------------|--------------|-----------|------------------|------------------|--------|--------|------------|----------|
| # Rating     | Max Winds    | Time      | Start            | End              | Length | Width  | Fatalities | Injuries |
| 1 <b>EF0</b> | 70 MPH       | 1810-1814 | 29.0990/-98.1300 | 29.1230/-98.1240 | 1.0 mi | 50 yds | 0          | 0        |

The NWS Storm Survey Team concluded a tornado touched down to the south of Floresville in Wilson County. A car port awning of a business was ripped off. A few tree limbs were also reported down.









| <b>Pandor</b> | ra Tornado | (Wilson   | County)          |                  |         |         |                   |          |
|---------------|------------|-----------|------------------|------------------|---------|---------|-------------------|----------|
| # Rating      | Max Winds  | Time      | Start            | End              | Length  | Width   | <b>Fatalities</b> | Injuries |
| 1 <b>EF0</b>  | 85 MPH     | 1857-1902 | 29.2470/-97.8740 | 29.2600/-97.8480 | 1.75 mi | 150 yds | 0                 | 0        |

The NWS Storm Survey Team concluded a tornado touched down near Pandora, just west of County Road 472. The tornado damaged crops in an open field. The tornado crossed County Road 472 and continued to the east-northeast. Several large tree limbs were snapped and a few trees uprooted. A mobile home had damage to the skirting and a tin roof of a patio cover peeled off. A metal carport was also collapsed. Another home had shingle damage. A small barn was also heavily damaged.















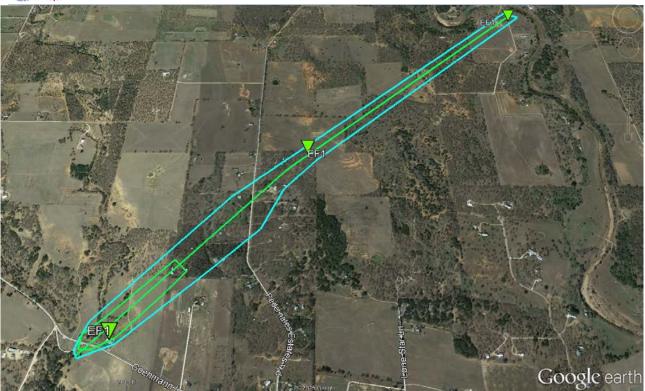


| Frederi      | cksburg T | ornado (  | Gillespie Cou    | nty)             |        |         |            |          |
|--------------|-----------|-----------|------------------|------------------|--------|---------|------------|----------|
| # Rating     | Max Winds | Time      | Start            | End              | Length | Width   | Fatalities | Injuries |
| 1 <b>EF1</b> | 95 MPH    | 1233-1236 | 30.2462/-98.8038 | 30.2710/-98.7758 | 2.4 mi | 100 vds | 0          | 0        |

The NWS Storm Survey Team concluded a tornado touched down near Goehmann Lane on the eastern portions of Fredericksburg. The tornado traveled to the northeast crossing Pedernales Estates Road before lifting near Lonesome Trail. Damage was primarily to trees but a water pump station on Goehmann Lane lost its roof and one brick wall.



























| Sandy        | Tornado (E | Blanco C  | ounty)           |                  |        |         |            |          |
|--------------|------------|-----------|------------------|------------------|--------|---------|------------|----------|
| # Rating     | Max Winds  | Time      | Start            | End              | Length | Width   | Fatalities | Injuries |
| 1 <b>EF0</b> | 85 MPH     | 1304-1309 | 30.3375/-98.4931 | 30.3751/-98.4244 | 4.9 mi | 200 yds | 0          | 0        |

The NWS Storm Survey Team concluded a tornado touched down near the intersection of Ranch Road 1320 and North Grape Creek. The tornado traveled to the northeast along Ranch Road 1320 eventually crossing Ranch Road 1323 and lifting before highway 281. Damage was primarily to numerous trees which were uprooted or suffered damage to large limbs. Two barns suffered damage as well.

















| Swiss A      | Alp Tornac | lo (Fayet | te County)       |                  |        |         |                   |          |
|--------------|------------|-----------|------------------|------------------|--------|---------|-------------------|----------|
| # Rating     | Max Winds  | Time      | Start            | End              | Length | Width   | <b>Fatalities</b> | Injuries |
| 1 <b>EF1</b> | 105 MPH    | 1816-1824 | 29.7870/-96.9510 | 29.8310/-96.9060 | 4.0 mi | 100 yds | 0                 | 0        |

The NWS Storm Survey Team concluded a tornado touched down just west of Swiss Alp and moved northeast for four miles. Two homes sustained substantial roof damage. Several trees were snapped at their trunks. Multiple barns sustained roof damage and a few small structures were destroyed.

















| Wood I       | Ranch Tor | nado (Wi  | Iliamson Cou     | nty)             |         |         |            |          |
|--------------|-----------|-----------|------------------|------------------|---------|---------|------------|----------|
| # Rating     | Max Winds | Time      | Start            | End              | Length  | Width   | Fatalities | Injuries |
| 1 <b>EF1</b> | 110 MPH   | 1945-1947 | 30.6380/-97.7315 | 30.6423/-97.7291 | 0.33 mi | 100 vds | 0          | 0        |













