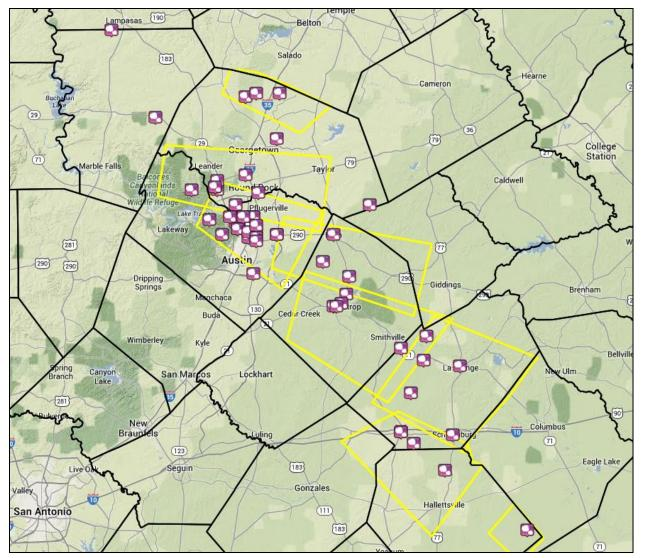
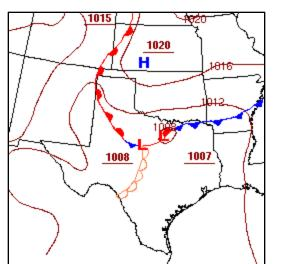
# March 28, 2014 – Dryline Hail Event



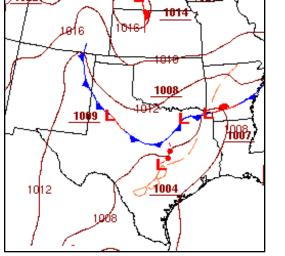


Austin -San Antonio Weather Forecast Office

### **Synoptic Set Up - Synopsis**



1PM/18Z Weather Prediction Center Surface Analysis



A springtime pattern with moist air in place over South Central Texas and a dryline out in West Texas set up on March 28<sup>th</sup>.

The dryline divided the warm and moist air with dewpoints in the 60s to the east, and dry air with dewpoints in the 30s to the west.

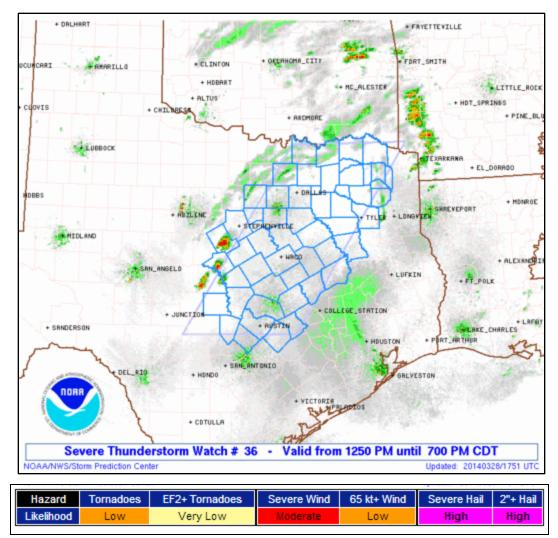
Around noon, breaks in the clouds over the I-35 corridor allowed the sun to warm surface temperatures. This warm air helped to trigger thunderstorms.

Storms began to the north of the area in Lampasas and Comanche counties and then slowly developed southward toward the Austin area.

As the dryline and storms moved east they moved into areas with large Convective Available Potential Energy (CAPE) which helped the storms updrafts grow and lift the hail aloft so that it could grow. We received multiple reports of 1.75" inch hail.

4PM/21Z Weather Prediction Center Surface Analysis

### **Severe Thunderstorm Watch**



Issued by Storm Prediction Center in Norman, OK

Initially issued for Bastrop, Blanco, Burnet, Hays, Lee, Llano, Travis, and Williamson Counties in South Central Texas.

Caldwell and Fayette Counties were added to the Watch at 5:14pm

Primary Threats Included:

- Large Hail to 3" in diameter
- Damaging wind gusts to
   70mph
- A few tornados possible.



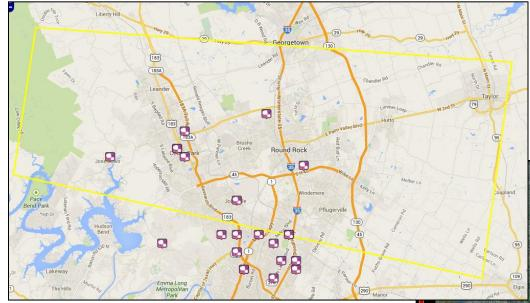
North Central Williamson

3:37pm – 4:15pm



### Reports:

• 3:49pm...1.75" Hail...1 E Jarrell

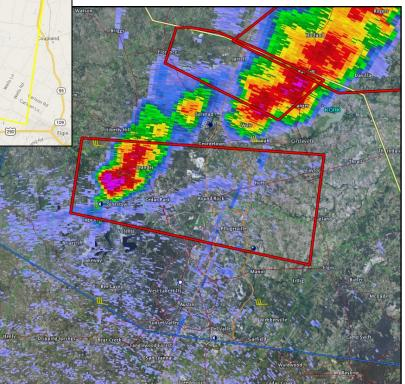


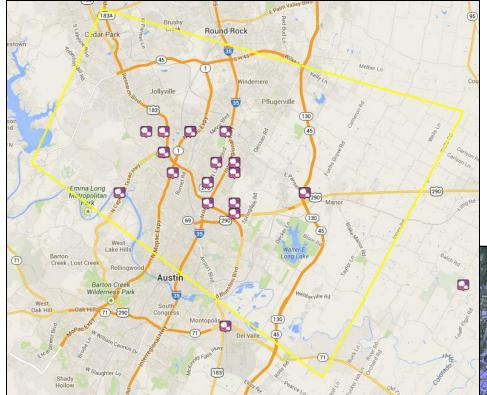
#### Reports:

- 4:10pm...0.25" Hail...1 SE Cedar Park
- 4:15pm...0.25" Hail...Cedar Park
- 4:15pm...0.50" Hail...3 NW Round Rock
- 4:15pm...0.75" Hail...2 NNW Windemere
- 4:16pm...0.70" Hail...Jonestown
- 4:21pm...1.75" Hail...1 NE Cedar Park
- 4:22pm...1.50" Hail...Cedar Park
- 4:30pm...1.75" Hail...Jollyville
- 4:41pm...0.50" Hail...3 S Wells Branch

Southern Williamson Northern Travis

4:02pm – 4:45pm





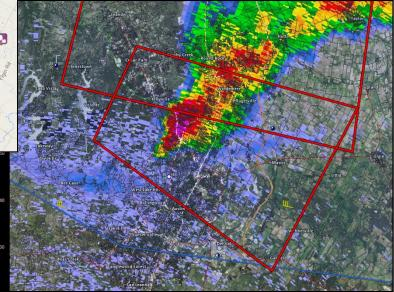
- 4:44pm...1.75" Hail...5 NE Austin
- 4:45pm...1.75" Hail...2 W Manor
- 4:45pm...1.00" Hail...5 ENE Austin
- 4:48pm...0.70" Hail...3 SW Wells Branch
- 4:52pm...1.00" Hail...5 ENE Austin

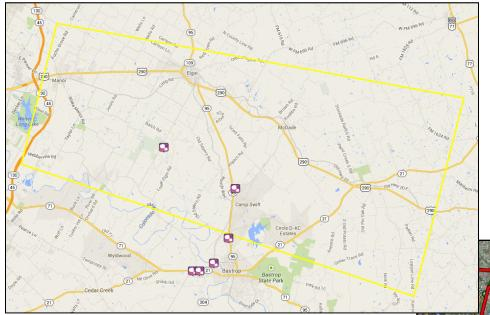
East Central Travis Extreme South Central Williamson

4:33pm – 5:15pm

Selected Storm Reports:

- 4:33pm...1.00" Hail...6 N Austin
- 4:36pm...0.50" Hail...3 SW Wells Branch
- 4:42pm...1.75" Hail...4 NE Austin






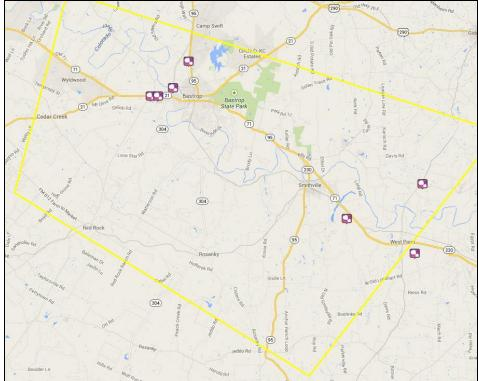
Northern Bastrop Central Lee East Central Travis

5:06pm – 5:45pm

### Reports:

- 5:15pm...1.75" Hail...7 SSW Elgin
- 5:20pm...0.75" Hail...2 NW Camp Swift



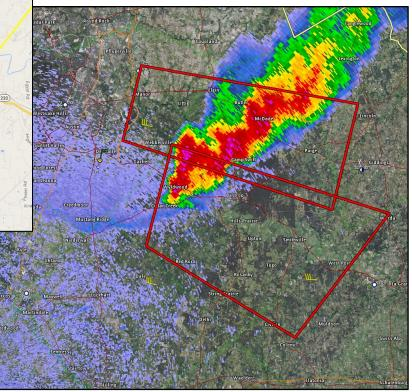


Reports:

- 5:25pm...1.00" Hail...3 NNW Bastrop
- 5:30pm...1.00" Hail...2 W Bastrop
- 5:33pm...1.75" Hail...4 W Bastrop
- 6:09pm...1.00" Hail...9 E Smithville
- 6:09pm...1.25" Hail... 4 SE Smithville

Southern Bastrop Western Fayette Extreme South Central Lee

5:23pm – 6:15pm



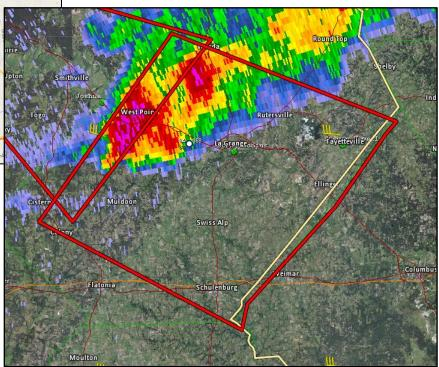


Reports:

- 6:09pm...1.00" Hail...9 E Smithville
- 6:12pm...0.88" Hail... 8 NNE Muldoon
- 6:29pm...0.25" Hail...La Grange
- 6:30pm...0.25" Hail...Muldoon
- 6:48pm...0.25" Hail...Schulenburg

Fayette County Extreme North Central Lavaca Extreme South Central Lee

6:09pm – 7:00pm



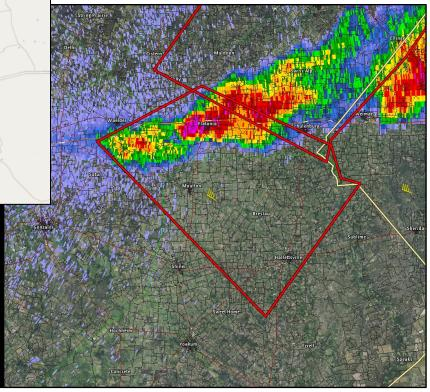


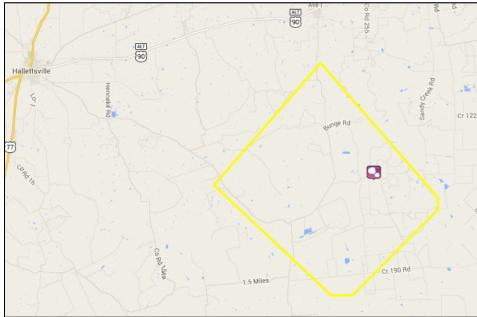
Reports:

- 6:50pm...1.00" Hail...4 SE Flatonia
- 7:10pm...0.50" Hail...8 N Hallettsville

Southwestern Fayette Northeastern Gonzales Northwestern Lavaca

6:44pm – 7:30pm



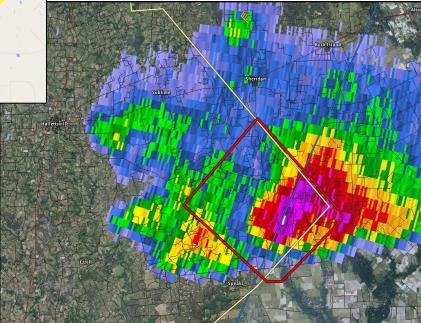


East Central Lavaca

7:42pm – 8:00pm

### Reports:

• 7:42pm...1.00" Hail...9 NE Speaks



0235 PM HAIL 5 ESE FLORENCE 30.81N 97.71W 03/28/2014 E0.25 INCH WILLIAMSON TX LAW ENFORCEMENT 0330 PM HAIL BERTRAM 30.74N 98.06W 03/28/2014 E0.50 INCH BURNET TX PUBLIC 0335 PM HAIL 4 W JARRELL 30.82N 97.67W 03/28/2014 E1.25 INCH WILLIAMSON TX COCORAHS 0349 PM HAIL 1 E JARRELL 30.82N 97.58W 03/28/2014 E1.75 INCH WILLIAMSON TX LAW ENFORCEMENT 0405 PM HAIL WEIR 30.67N 97.59W 03/28/2014 E1.00 INCH WILLIAMSON TX TRAINED SPOTTER 0410 PM HAIL 1 SE CEDAR PARK 30.50N 97.82W 03/28/2014 E0.25 INCH WILLIAMSON TX PUBLIC 0415 PM HAIL CEDAR PARK 30.51N 97.83W 03/28/2014 E0.25 INCH WILLIAMSON TX TRAINED SPOTTER 30.49N 97.66W 0415 PM HAIL 2 NNW WINDEMERE 03/28/2014 E0.75 INCH WILLIAMSON TX TRAINED SPOTTER 0415 PM HAIL 3 NW ROUND ROCK 30.55N 97.71W 03/28/2014 E0.50 INCH WILLIAMSON TX TRAINED SPOTTER

31.03N 98.23W

TX TRAINED SPOTTER

 0415 PM
 HAIL
 5 SW ANDERSON MILL
 30.40N
 97.85W

 03/28/2014
 E1.25 INCH
 TRAVIS
 TX
 TRAINED SPOTTER

0416 PM HAIL JONESTOWN 30.50N 97.92W 03/28/2014 E0.70 INCH TRAVIS TX PUBLIC

0235 PM HAIL

17 NE TOW

03/28/2014 E1.00 INCH BURNET



Photo Credit: Brenda C. Jarrell, TX



Photo Credit: Nancy H. Jarrell, TX

0421 PM HAIL 1 NE CEDAR PARK 30.53N 97.82W 03/28/2014 E1.75 INCH WILLIAMSON TX EMERGENCY MNGR 0422 PM HAIL CEDAR PARK 30.51N 97.83W 03/28/2014 E1.50 INCH WILLIAMSON TX TRAINED SPOTTER IOLLYVILLE 0430 PM HAIL 30.45N 97.75W 03/28/2014 E1.75 INCH WILLIAMSON TX TRAINED SPOTTER 0430 PM HAIL 3 S WELLS BRANCH 30.41N 97.68W 03/28/2014 E0.25 INCH TRAVIS TX TRAINED SPOTTER 0430 PM HAIL 4 N AUSTIN 30.37N 97.74W 03/28/2014 E1.00 INCH TRAVIS TX TRAINED SPOTTER 0430 PM HAIL 4 SSW WELLS BRANCH 30.40N 97.70W 03/28/2014 E1.00 INCH TRAVIS TX PUBLIC 3 S JOLLYVILLE 30.41N 97.75W 0433 PM HAIL 03/28/2014 E0.75 INCH TRAVIS TX PUBLIC HALF TO THREE QUARTER INCH HAIL 0433 PM HAIL 6 N AUSTIN 30.39N 97.75W 03/28/2014 M1.00 INCH TRAVIS TX TRAINED SPOTTER 0434 PM HAIL 5 S WELLS BRANCH 30.37N 97.67W 03/28/2014 E0.75 INCH TRAVIS TX TRAINED SPOTTER 0435 PM HAIL 4 NW AUSTIN 30.35N 97.80W 03/28/2014 M1.00 INCH TRAVIS TX PUBLIC

1 INCH HAIL AT SPICEWOOD SPRINGS AND MOPAC



Photo Credit: Monica H. // Dime Size Hail in Cedar Park, TX



Photo Credit: Nikki C. Hail near Metric & Mopac in Austin

0435 PM HAIL 3 SSW JOLLYVILLE 30.41N 97.77W 03/28/2014 M1.00 INCH TRAVIS TX CO-OP OBSERVER

HAIL STONES RANGING FROM PEA SIZE TO ONE INCH OCCURRING ON AND OFF FOR MORE THAN FIVE MINUTES

0436 PM HAIL 3 SW WELLS BRANCH 30.41N 97.72W 03/28/2014 E0.50 INCH TRAVIS TX PUBLIC

0438 PM HAIL 4 N AUSTIN 30.37N 97.74W 03/28/2014 E1.00 INCH TRAVIS TX PUBLIC

#### NICKEL TO QUARTER SIZE HAIL

0440 PM HAIL	4 S WELLS BRANCH	H 30.38N 97.69W
03/28/2014 E0.75 INC	H TRAVIS	TX TRAINED SPOTTER
0441 PM HAIL	3 S WELLS BRANCH	H 30.41N 97.68W
03/28/2014 E0.50 INC	H TRAVIS	TX TRAINED SPOTTER
0442 PM HAIL	4 NE AUSTIN	30.34N 97.70W
03/28/2014 E1.75 INC	H TRAVIS	TX STORM CHASER
0444 PM HAIL	5 NE AUSTIN	30.36N 97.70W
03/28/2014 E1.75 INC	H TRAVIS	TX TRAINED SPOTTER
0445 PM HAIL	5 ENE AUSTIN	30.34N 97.67W
03/28/2014 E1.00 INC	H TRAVIS	TX TRAINED SPOTTER
0445 PM HAIL	2 W MANOR	30.35N 97.59W
03/28/2014 M1.75 INC	CH TRAVIS	TX TRAINED SPOTTER
REPORTED BY 1	FRAINED SPOTTERS	

0445 PM HAIL 7 NE AUSTIN 03/28/2014 M1.00 INCH TRAVIS

30.38N 97.67W TX TRAINED SPOTTER Photo Credit: James G. Hail two miles west of Manor, TX



0445 PM HAIL 2 W MANOR 03/28/2014 E1.75 INCH TRAVIS 30.35N 97.59W TX TRAINED SPOTTER

30.15N 97.32W

TX PUBLIC

30.11N 97.37W

30.11N 97.36W

TX TRAINED SPOTTER

TX EMERGENCY MNGR

 0448 PM
 HAIL
 3 SW WELLS BRANCH
 30.41N
 97.72W

 03/28/2014
 E0.70 INCH
 TRAVIS
 TX
 TRAINED SPOTTER

0452 PM HAIL 5 ENE AUSTIN 30.33N 97.67W 03/28/2014 E1.00 INCH TRAVIS TX TRAINED SPOTTER

 0503 PM
 HAIL
 ELGIN
 30.35N
 97.37W

 03/28/2014
 E1.75 INCH
 BASTROP
 TX
 EMERGENCY MNGR

#### ELGIN HIGH SCHOOL

0508 PM	HAIL	11 SSE THRALL	30.45N 97.23W
03/28/201	4 E0.50 INC	H WILLIAMSON	TX TRAINED SPOTTER

#### PEA TO HALF INCH HAIL

 0515 PM
 HAIL
 7 SSW ELGIN
 30.26N
 97.41W

 03/28/2014
 E1.75 INCH
 BASTROP
 TX
 EMERGENCY MNGR

0520 PM HAIL 2 NW CAMP SWIFT 30.21N 97.31W 03/28/2014 E0.75 INCH BASTROP TX EMERGENCY MNGR

0525 PM HAIL 3 NNW BASTROP 03/28/2014 E1.00 INCH BASTROP

0530 PM HAIL 2 W BASTROP 30.12N 97.34W 03/28/2014 E1.00 INCH BASTROP TX TRAINED SPOTTER

0533 PM HAIL 4 W BASTROP 03/28/2014 M1.75 INCH BASTROP

0535 PM HAIL 4 W BASTROP 03/28/2014 E1.75 INCH BASTROP



Photo Credit: Steve L. // Bastrop, TX



Photo Credit: James R. // Near Elgin, TX

0609 PM HAIL 4 SE SMITHVILLE 03/28/2014 M1.25 INCH FAYETTE

0609 PM HAIL 9 E SMITHVILLE 03/28/2014 M1.00 INCH FAYETTE 29.97N 97.11W TX TRAINED SPOTTER

30.01N 97.01W TX TRAINED SPOTTER

### MOST HAILSTONES RANGED FROM ONE HALF TO THREE QUARTERS OF AN INCH

0612 PM HAIL 8 NN 03/28/2014 E0.88 INCH		
0629 PM HAIL LA C 03/28/2014 E0.25 INCH		
0630 PM HAIL MUL 03/28/2014 E0.25 INCH	DOON 2 FAYETTE 5	29.82N 97.07W TX PUBLIC
0640 PM HAIL FLAT 03/28/2014 E1.00 INCH	FONIA 29 FAYETTE 7	9.69N 97.11W TX PUBLIC
0643 PM HAIL FLAT 03/28/2014 E0.70 INCH	FONIA 29 FAYETTE 7	9.69N 97.11W TX PUBLIC
0648 PM HAIL SCH 03/28/2014 E0.25 INCH	ULENBURG FAYETTE	29.68N 96.91W TX PUBLIC
0650 PM HAIL 4 SE 03/28/2014 E1.00 INCH		
0710 PM HAIL 8 N I 03/28/2014 E0.50 INCH		
0742 PM HAIL 9 NE 03/28/2014 E1.00 INCH		

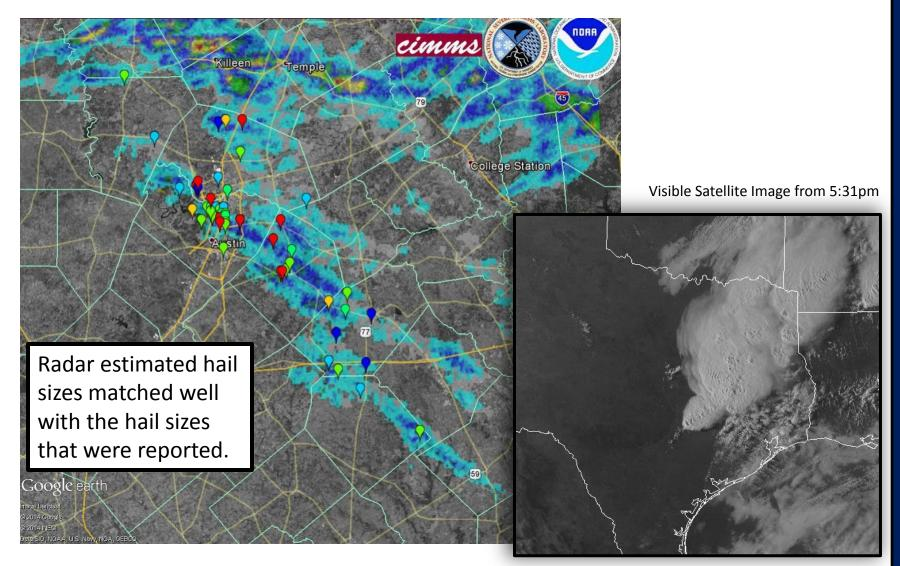


Photo Credit: Martin C. // Pea Size Hail in Muldoon, TX

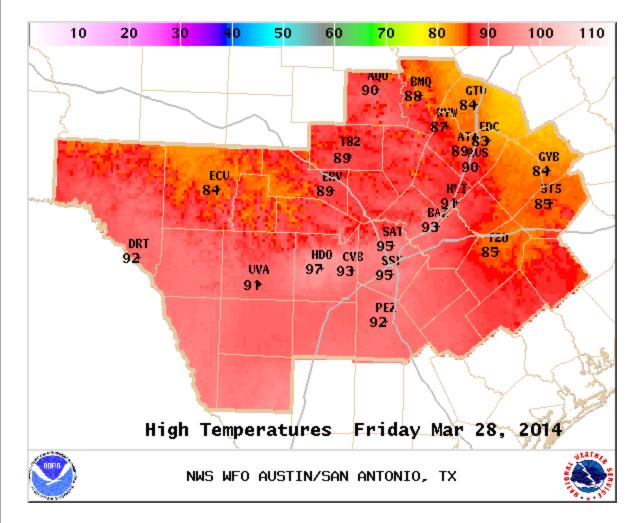


Photo Credit: Lora C. // Looking S from La Grange, TX

### **Radar Hail Estimates & Satellite**

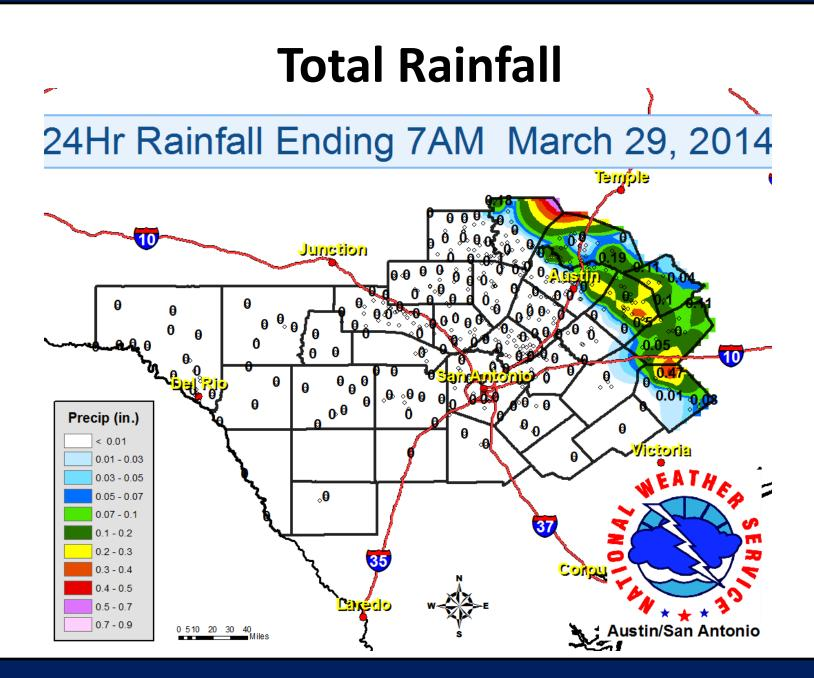


## **Heat Behind Dryline**



Temperatures soared behind the dryline as the dry air warmed coming down off the Hill Country. While most areas saw highs around 90, the San Antonio and Hondo areas reached highs of 95 and 97 respectively.

In the east, where clouds and the thunderstorms persisted through the afternoon, high temperatures for the 28<sup>th</sup> were only in the mid 80s.



### **Social Media**





Austin/San Antonio, TX Weather Forecast Office weather.gov/ewx



US National Weather Service Austin-San Antonio, Texas



@NWSSanAntonio

Photo Credit: Martin C. Storm arriving in Muldoon, TX