March 19-20, 2012 Severe Storms Event

A severe storm and minor flood event occurred from late afternoon on March 19 through midmorning on March 20, 2012. There were three confirmed tornadoes just to the southwest of metro San Antonio, over two dozen hail reports (including up to baseball-size), and widespread rainfall of 2 to 5 inches along and east of U.S. Highway 281. Minor to moderate river flooding occurred at locations along and east of the Interstate 35 corridor, and numerous low water crossings and other flood prone urban locations were under water through early afternoon on the 20th.

The primary ingredients producing the event included a deep upper level trough (i.e., stretching from the Canadian border into northern Mexico), cold front with a Pacific-origin airmass behind it (i.e., slightly cooler, but much drier air), and moist Gulf air (dew points in the 60s) in place across South Central Texas ahead of the upper level trough and cold front, which moved slowly from west to east across Texas. Thunderstorms first developed along the front in Val Verde County, and quickly became severe, with the first severe thunderstorm warning being issued at 2:30 pm CDT. These storms in the west eventually congealed into a line of storms along the eastward-moving front, while additional supercell storms developed just west of Interstate 35 and to the southwest of metro San Antonio.

One of the supercells produced three tornadoes (details in a table below) between 8:06 and 8:30 pm, with initial estimates of a dozen people injured, 22 homes destroyed, 16 with major damage, and 9 with minor damage. Most of the homes destroyed or with major damage were mobile homes. There was one fatality; a woman in her car was swept of the road by West Yegua Creek near Fedor. A Mesoscale Convective System (MCS) comprised of storms that had developed earlier over the west, then slowly moved across the area, bringing heavy rain, gusty winds, and pea to dime-size hail. Some of the larger rainfall amounts included 4.83 inches 5 miles north-northwest of Burnet, 4.78 inches 3 1/2 miles northwest of Marble Falls, and 4.02 inches at Tow.

The following pages contain selected graphics, pictures, and tables from the event.




Figure 1. Radar Base Reflectivity, 0.25 km resolution, at 8:09 pm CDT March 19, 2012, near the time of the first tornado touchdown near Devine, TX.




Figure 2. Radar Storm-Relative Velocity, 0.25 km resolution, at 8:09 pm CDT March 19, 2012, near the time of the first tornado touchdown near Devine, TX. Yellow arrows show the mesocyclone rotation, the tornado being located in-between the arrows.

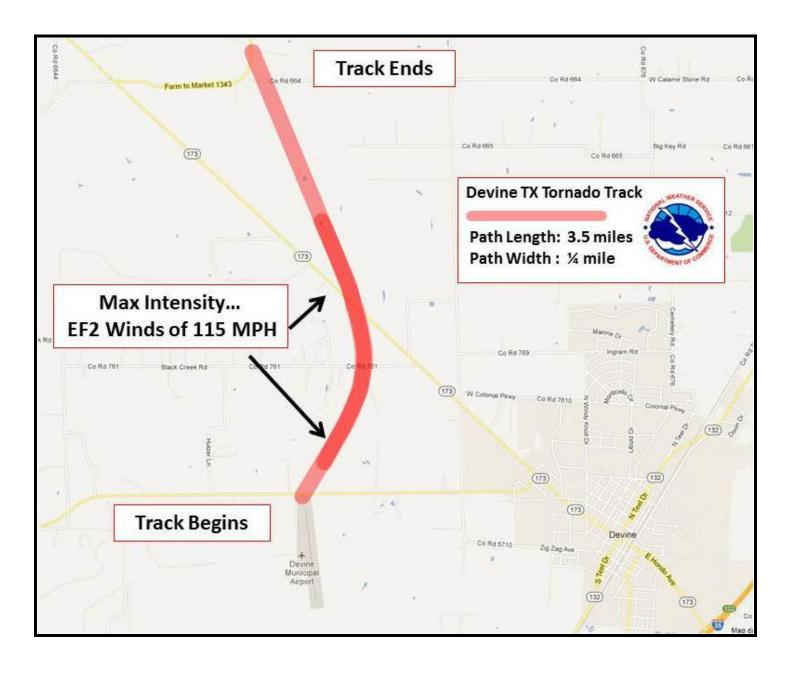


Figure 3. Storm survey track for the Devine, TX, EF2 Tornado on March 19, 2012.



Figure 4. A mobile home destroyed by the EF2 Tornado near Devine, TX, on March 19, 2012.



Figure 5. A steel frame shed severely damaged by the EF1 Tornado near Natalia, TX, on March 19, 2012.

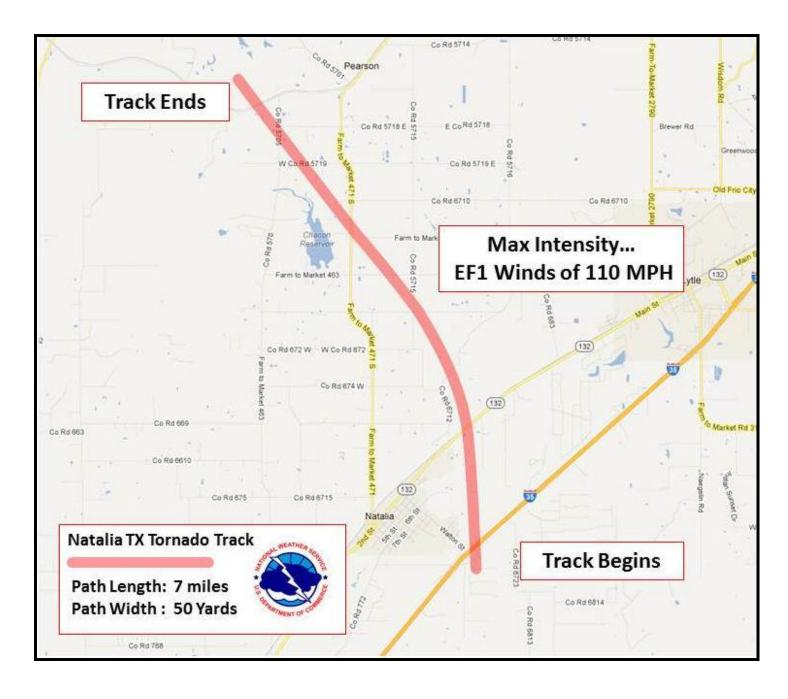


Figure 6. Storm survey track for the Natalia, TX, EF1 Tornado on March 19, 2012.

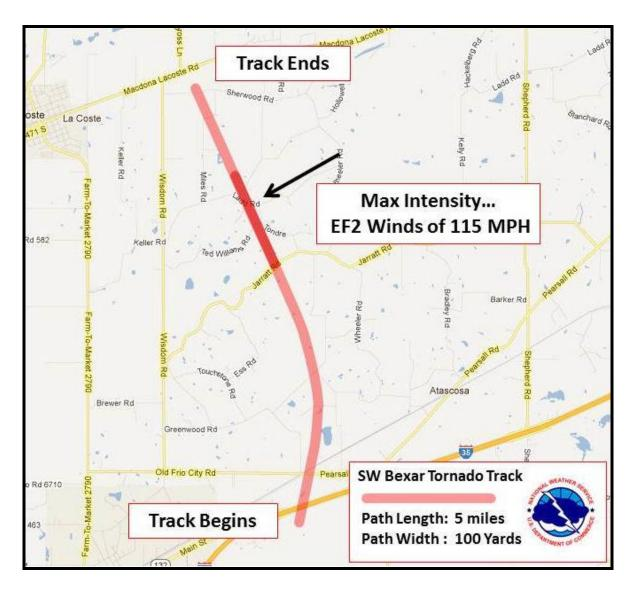


Figure 7. Storm survey track for the southwestern Bexar County, TX, EF2 Tornado on March 19, 2012.



Figure 8. A home severely damaged By the EF2 Tornado in southwestern Bexar County, TX, on March 19, 2012.

PUBLIC INFORMATION STATEMENT

NATIONAL WEATHER SERVICE AUSTIN/SAN ANTONIO TX 442 PM CDT TUE MAR 20 2012

...PRELIMINARY STORM DAMAGE SURVEY FOR MEDINA AND BEXAR COUNTIES...

A NATIONAL WEATHER SERVICE STORM DAMAGE SURVEY WAS CONDUCTED THIS MORNING AND AFTERNOON IN SOUTHEAST MEDINA COUNTY AND SOUTHWEST BEXAR COUNTY. THE FOLLOWING INFORMATION SHOULD BE USED AS PRELIMINARY AND IS STILL SUBJECT TO CHANGE.

SOUTHWEST BEXAR COUNTY

EVENT DATE: MARCH 19 2012

EVENT RATING: EF2

ESTIMATED PEAK WINDS (MPH): 115 MPH

FATALITIES: 0

EVENT START TIME/LOCATION COORDINATES: 29.245/-98.761 AT 822 PM EVENT END TIME/LOCATION COORDINATES: 29.315/-98.783 AT 832 PM

DAMAGE PATH LENGTH (IN MILES): 5 MILES DAMAGE PATH WIDTH (IN YARDS): 100 YARDS

NATALIA, MEDINA COUNTY

EVENT DATE: MARCH 19 2012

EVENT RATING: EF1

ESTIMATED PEAK WINDS (MPH): 110 MPH

FATALITIES: 0

EVENT START TIME/LOCATION COORDINATES: 29.182/-98.841 AT 805 PM EVENT END TIME/LOCATION COORDINATES: 29.271/-98.892 AT 820 PM

DAMAGE PATH LENGTH (IN MILES): 7 MILES DAMAGE PATH WIDTH (IN YARDS): 50 YARDS

DEVINE, MEDINA COUNTY

EVENT DATE: MARCH 19 2012

EVENT RATING: EF2

ESTIMATED PEAK WINDS (MPH): 115 MPH

FATALITIES: 0

EVENT START TIME/LOCATION COORDINATES: 29.144/-98.942 AT 750 PM EVENT END TIME/LOCATION COORDINATES: 29.190/-98.949 AT 800 PM

DAMAGE PATH LENGTH (IN MILES): 3.5 MILES DAMAGE PATH WIDTH (IN MILES): 1/4 MILE WIDE

THESE THREE TORNADOES CAME FROM THE SAME PARENT SUPERCELL THUNDERSTORM AS IT MOVED FROM SOUTHEAST MEDINA COUNTY INTO SOUTHWEST BEXAR COUNTY. THE TORNADOES ALL HAVE CURVED PATHS THAT MOVED GENERALLY NORTH AND THEN NORTHWEST AS THE TORNADOES WEAKENED.

DAMAGE ASSESSMENT IS STILL ONGOING AND OTHER TORNADO TRACKS ARE STILL POSSIBLE WITH THE STORMS FROM MARCH 19TH.

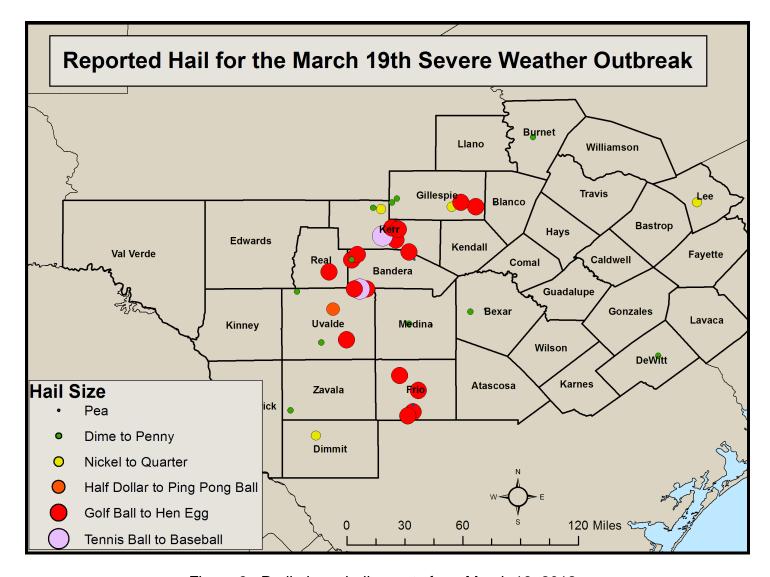


Figure 9. Preliminary hail reports from March 19, 2012.

PRELIMINARY LOCAL STORM REPORT...SUMMARY

NATIONAL WEATHER SERVICE AUSTIN/SAN ANTONIO TX 332 PM CDT TUE MAR 20 2012

TIME	EVENTMAGREMARKS	CITY LOCATIONCOUNTY LOCATION.		
0310 PM 03/19/2012	HAIL M1.00 INCH	12 NE JUNO VAL VERDE	ΤX	30.27N 100.97W COCORAHS
0532 PM 03/19/2012	HAIL E1.75 INCH	4 S KNIPPA UVALDE	TX	29.24N 99.63W EMERGENCY MNGR

GOLFBALL SIZE HAIL REPORTED 4 MILES SOUTH OF HIGHWAY 90 NEAR KNIPPA.

0612 PM 03/19/2012	HAIL E1.75 INCH	3 E UTOPIA UVALDE	TX	29.62N 99.48W CO-OP OBSERVER
	QUARTER UP TO GC	LFBALL HAIL IN UTOP	PIA.	
	HAIL E1.75 INCH	3 NE DILLEY FRIO	TX	28.70N 99.13W PUBLIC
0635 PM 03/19/2012	HAIL E1.75 INCH	2 N LEAKEY REAL	TX	
	HAIL E0.25 INCH	6 NNE DILLEY FRIO	TX	
0639 PM 03/19/2012	HAIL E1.75 INCH	6 ESE FRIO TOWN FRIO		28.97N 99.23W PUBLIC
	INTERSECTION OF HOUSE	US57 AND FM140 WALL	CLOU	D WENT OVER
0646 PM 03/19/2012	HAIL E1.75 INCH	2 S PEARSALL FRIO	TX	28.86N 99.09W PUBLIC
	DAMAGE TO PICKUP	ON FM1582		
0648 PM 03/19/2012	HAIL E0.70 INCH	6 NW MOUNTAIN HOME KERR	TX	30.23N 99.43W AMATEUR RADIO
	HAIL E1.00 INCH	4 N MOUNTAIN HOME KERR		30.22N 99.37W PUBLIC
		2 N LEAKEY REAL		29.75N 99.76W DEPT OF HIGHWAYS
	GOLFBALL SIZE HAIL ALONG WITH 2 INCHES OF RAINFALL IN LESS THAN AN HOUR.			
0705 PM 03/19/2012	HAIL E0.70 INCH	HARPER GILLESPIE	TX	30.30N 99.25W PUBLIC
	ON GOING DIME HA	IL IN THE CITY OF H	IARPER	
		LOST MAPLES STATE BANDERA		
0712 PM 03/19/2012	HAIL E1.75 INCH	LOST MAPLES STATE BANDERA	PARK TX	29.84N 99.59W PARK SERVICE

0715 PM 03/19/2012	FLASH FLOOD	3 SW HARPER GILLESPIE	TX	30.27N 99.29W COCORAHS
	LOW WATER CROSSIN	NG FLOODED SMALL	TREE	LIMBS DOWN
		3 SW HARPER GILLESPIE		
	LOW WATER CROSSIN	NG FLOODED SMALL	TREE	LIMBS DOWN
0715 PM 03/19/2012	HAIL E0.75 INCH	3 SW HARPER GILLESPIE	TX	30.27N 99.29W COCORAHS
	VERY HEAVY RAIN	NG FLOODED SMALL		
0726 PM 03/19/2012	HAIL E1.75 INCH	DILLEY FRIO	TX	28.67N 99.17W PUBLIC
		7 W CASTROVILLE MEDINA		29.35N 98.99W AMATEUR RADIO
0800 PM 03/19/2012	HAIL E1.75 INCH	2 N LEAKEY REAL	TX	29.75N 99.76W DEPT OF HIGHWAYS
	PEA TO GOLFBALL S	SIZE HAIL WITH SOME	DAMA(GE.
0806 PM 03/19/2012	TORNADO	2 SSW LYTLE MEDINA	TX	29.21N 98.81W TRAINED SPOTTER
	POWER FLASHES AND MARKER 127.	D OVERTURNED SEMI TH	RAILEI	R AT I-35 MILE
0810 PM 03/19/2012	HAIL M1.75 INCH	3 W INGRAM KERR	ΤX	30.08N 99.28W COCORAHS
	INCH TO INCH AND	THREE QUARTER SIZE	HAIL	
	HAIL E1.75 INCH	6 SSW INGRAM KERR		29.99N 99.26W BROADCAST MEDIA
	GOLFBALL HAIL REI	PORTED NEAR UPPER TU GHWAY 16.	JRTLE	CREEK 6 1 2
	HAIL E2.75 INCH	4 SSW HUNT KERR		30.02N 99.36W COCORAHS

WALNUT SIZE TO NEAR BASEBALL SIZE HAIL.

0820 PM 03/19/2012	TORNADO	3 NNW DEVINE MEDINA	TX	29.19N 98.93W DEPT OF HIGHWAYS
	POWERLINES KNOCKE NEAR DEVINE.	ED DOWN AT COUNTY RC)AD 66	54 AND 5710
03/19/2012	HAIL E1.00 INCH	KERR		30.08N 99.24W CO-OP OBSERVER
0829 PM 03/19/2012	HAIL E1.75 INCH	3 W INGRAM KERR	TX	30.08N 99.29W PUBLIC
0830 PM 03/19/2012		2 ESE LACOSTE BEXAR		29.30N 98.78W EMERGENCY MNGR
		DAMAGE OF 6 HOMES C D LADD ROAD. TWO NON PORTED.		
0830 PM 03/19/2012	HAIL M1.75 INCH	INGRAM KERR	TX	30.07N 99.24W CO-OP OBSERVER
	GOLFBALL SIZE HAD	L.		
		1 S SEA WORLD BEXAR		
	HALF INCH SIZE HA	AIL NEAR SEA WORLD.		
0905 PM 03/19/2012	HAIL E1.25 INCH	3 S CONCAN UVALDE	TX	29.47N 99.73W EMERGENCY MNGR
0905 PM 03/19/2012	HAIL M0.25 INCH		TX	30.08N 99.28W COCORAHS
	PEA SIZE HAIL			
0920 PM 03/19/2012		UTOPIA UVALDE	TX	29.62N 99.53W EMERGENCY MNGR
	HAIL M0.25 INCH	3 SSW CAMP VERDE BANDERA		29.84N 99.12W COCORAHS
	PEA SIZE HAIL.			
0943 PM 03/19/2012	HAIL M0.50 INCH		TX	29.60N 100.00W COCORAHS

NO DAMAGES 2 MIN EVENT

0945 PM 03/19/2012	HAIL E0.50 INCH	2 W UVALDE UVALDE	TX	29.22N 99.82W LAW ENFORCEMENT	
	HALF INCH SIZE H	AIL.			
1000 PM 03/19/2012	HAIL M1.75 INCH	10 N VANDERPOOL BANDERA	TX	29.88N 99.55W CO-OP OBSERVER	
	2.04 INCHES OF R	AINFALL ALSO			
1000 PM 03/19/2012	HAIL M1.75 INCH	2 W UTOPIA UVALDE	TX	29.62N 99.57W NWS EMPLOYEE	
	HAIL RANGED IN S	IZE FROM PEA TO GOL	F BAL	L SIZE	
1000 PM 03/19/2012		10 SSE HARPER GILLESPIE			
	MAJOR FLOODING A ROADS CLOSED.	FFECTED 300 HOMES O	N RAN	CH PROPERTY	
1020 PM 03/19/2012	HAIL E0.50 INCH	1 WNW EAGLE PASS MAVERICK	TX	28.71N 100.50W COCORAHS	
	HALF INCH SIZE H	AIL DID SOME MINOR	TREE	DAMAGE.	
1030 PM 03/19/2012		2 NW KERRVILLE KERR		30.06N 99.16W DEPT OF HIGHWAYS	
	FM1338 CLOSED FROM SH27 NORTH TO GILLESPIE CO LINE DUE TO FLOODED LOW WATER CROSSINGS.				
		3 SE FREDERICKSBURGILLESPIE			
	HAIL E1.75 INCH	4 WNW CAMP VERDE KERR		29.90N 99.16W PUBLIC	
		IL FELL FO ABOUT AN OLF BALL MIXED IN.	HOUR	. MOSTLY PEA TO	
		2 W LBJ STATE PARK GILLESPIE			
	REPORT RELAYED B IN STONEWALL.	Y BROADCAST MEDIA O	F GOL	FBALL SIZE HAIL	
1041 PM 03/19/2012	HAIL E2.00 INCH	6 E FREDERICKSBURG GILLESPIE	TX	30.27N 98.77W TRAINED SPOTTER	
	2 INCH HAIL EAST	OF FREDERICKSBURG	NEAR	HIGHWAY 290	

REPORTED BY SPOTTER.

1043 PM 03/19/2012	HAIL E0.70 INCH	BURNET BURNET	TX	30.76N 98.23W LAW ENFORCEMENT
1057 PM 03/19/2012	HAIL E0.25 INCH	7 W JOHNSON CITY BLANCO		30.27N 98.52W PUBLIC
1120 PM 03/19/2012	FLASH FLOOD	INGRAM KERR	TX	30.08N 99.24W FIRE DEPT/RESCUE
		INGRAM TO HUNT CLOS EVERAL OTHER LOW WA		
1157 PM 03/19/2012		4 W MEDINA BANDERA		
	FM337 FROM MEDIN. LOW WATER CROSSI	A TO VANDERPOOL CLO NGS	SED DI	UE TO FLOODED
1201 AM 03/20/2012	FLASH FLOOD	7 S KERRVILLE KERR		29.94N 99.14W DEPT OF HIGHWAYS
		E TO FLOODED LOW WA		
1201 AM 03/20/2012	HAIL E0.25 INCH	2 SE LEON VALLEY BEXAR	TX	29.47N 98.59W COCORAHS
1210 AM 03/20/2012	HAIL E0.50 INCH	HONDO MEDINA	TX	29.36N 99.16W PUBLIC
1215 AM 03/20/2012	FLASH FLOOD	10 SSW KERRVILLE KERR		29.91N 99.20W DEPT OF HIGHWAYS
	SH16 CLOSED SOUT	H OF FM1273 DUE TO	FLOOD	ED LOW WATER
1230 AM 03/20/2012		8 NW MARBLE FALLS BURNET		30.66N 98.37W DEPT OF HIGHWAYS
	FM2342 CLOSED FROFLOODED LOW WATE:	OM PR4 SOUTH TO CAM R CROSSINGS	P BUC	KNER DUE TO
0100 AM 03/20/2012		1 S BANDERA BANDERA		
	HIGHWAY 173 SOUT	H TO DEVINE CLOSED	DUE T	O HIGH WATER.
		2 E PFLUGERVILLE TRAVIS		
	50 MPH WIND GUST	AT LAKE PFLUGERVIL	LE.	

0106 AM	FLASH FLOOD	3 W TARPLEY BANDERA		29.63N	99.33W
03/20/2012		BANDERA	TX	DEPT OF	HIGHWAYS
	FM470 FROM TARPLE WATER CROSSINGS	EY TO UTOPIA CLOSED	DUE :	ro floodi	ED LOW
0110 AM 03/20/2012	FLASH FLOOD	2 N MEDINA BANDERA	TX	29.83N DEPT OF	99.25W HIGHWAYS
	SH16 CLOSED FROM WATER OVER HWY	KERR CO LINE SOUTH	TO FI	12828 DUE	E TO
0110 AM 03/20/2012	FLASH FLOOD	9 N BURNET BURNET	TX	30.89N DEPT OF	98.23W HIGHWAYS
	FM2340 CLOSED EAS	ST OF US281 DUE TO I	FLOODI	ED LOW W <i>i</i>	ATER
0115 AM 03/20/2012	TSTM WND GST M50 MPH	SAN ANTONIO BEXAR	TX	29.46N AMATEUR	98.51W RADIO
	50 MPH WIND GUST ANTONIO.	REPORTED AT 1604 AN	ND BAI	NDERA IN	SAN
0120 AM 03/20/2012	HAIL E1.00 INCH	1 SSW CARRIZO SPRIN	NGS TX	28.52N COCORAHS	
0124 AM 03/20/2012		7 S VANDERPOOL BANDERA			
	FM187 CLOSED FROM	M VANDERPOOL SOUTH T	ro fm	170 DUE 1	0
0130 AM 03/20/2012		2 S MARBLE FALLS BURNET			98.27W HIGHWAYS
	FM2147 CLOSED FRO	OM US281 EAST DUE TO) FLO	DDED LOW	WATER
0132 AM 03/20/2012		1 N BERTRAM BURNET			
	FM1174 CLOSED FRO	OM SH29 NORTH DUE TO) FLO	DDED LOW	WATER
0141 AM 03/20/2012	FLASH FLOOD	2 NNE BURNET BURNET			98.22W HIGHWAYS
	FM963 CLOSED FROM	M BURNET NORTH TO BI	ETHEL	DUE TO E	FLOODED

FM963 CLOSED FROM BURNET NORTH TO BETHEL DUE TO FLOODED LOW WATER CROSSINGS

0142 AM 03/20/2012	FLASH FLOOD	2 NE BERTRAM BURNET	TX	30.76N 98.03W DEPT OF HIGHWAYS
	FM243 CLOSED FROM	M SH29 TO US183 DUE	TO F	LOODED LOW
0155 AM 03/20/2012	FLASH FLOOD	10 SW LLANO LLANO	TX	30.65N 98.79W DEPT OF HIGHWAYS
		E TO FLOODED LOW WA' EK AND HICKORY CREE!		ROSSINGS
0200 AM 03/20/2012	FLASH FLOOD	2 E BOERNE KENDALL		29.80N 98.71W COCORAHS
	FLOODING OF RESI	DENTIAL STREETS		
0200 AM 03/20/2012	FLASH FLOOD	5 NNE BURNET BURNET	TX	30.83N 98.20W LAW ENFORCEMENT
	NUMEROUS RAODS II AND 963.	N BURNET CLOSED INC	LUDIN	G HIGHWAY 120
0207 AM 03/20/2012		AUSTIN TRAVIS		30.31N 97.75W EMERGENCY MNGR
		SPICEWOOD SPRINGS RES IN THE CITY OF A		
0212 AM 03/20/2012	FLASH FLOOD	SAN ANTONIO BEXAR	TX	29.46N 98.51W DEPT OF HIGHWAYS
	SANDSTONEAND	SUNBURSTORSINGED SLEEPY HOLLOW AT SUI CLOSED DUE TO FLOOD	NBURS	T AS WELL AS
0230 AM 03/20/2012	FLASH FLOOD	3 NE LLANO LLANO		30.78N 98.64W DEPT OF HIGHWAYS
	FM2241 CLOSED FROLOW WATER CROSSI	OM SH29 TO BLUFTON : NGS	STORE	DUE TO FLOODED
0300 AM 03/20/2012	FLASH FLOOD	5 S UHLAND CALDWELL		29.90N 97.79W COCORAHS
	HEAVY RAINS CLOSS OF MISTY LAND ANS	ED OFF SEVERAL ROAD: D CR229	S AND	BRIDGES VCNTY

0300 AM 03/20/2012	FUNNEL CLOUD	5 E RUNGE DEWITT	TX	28.89N 97.63W LAW ENFORCEMENT
	FUNNEL CLOUD SPO	TTED BY MEYERSVILLE		
0304 AM 03/20/2012		3 SSW BRIGGS BURNET		
	SWIFT WATER RESC	UE IN NORTHEASTERN	BURNE'	T COUNTY.
0330 AM 03/20/2012	FLASH FLOOD	SEGUIN GUADALUPE		
		INCLUDING WEIR LN. CROSSING AT CIBOLO		
	HAIL E0.50 INCH	2 N CUERO DEWITT		29.12N 97.29W PUBLIC
	MARBLE SIZE HAIL	AND 2.40 INCHES OF	RAIN	FALL.
0400 AM 03/20/2012	FLASH FLOOD	12 ESE LLANO LLANO		30.68N 98.49W DEPT OF HIGHWAYS
	FM3404 CLOSED DU	E TO WATER OVER KIN	GSLAN	D SLAB.
0400 AM 03/20/2012		3 NW MARBLE FALLS BURNET		30.62N 98.31W COCORAHS
	LOW WATER MARK 1 FM1980	.5 FEET CLOSED T	OBY D	RIVE JUST OFF
0400 AM 03/20/2012	FLASH FLOOD	1 N BASTROP BASTROP		30.13N 97.31W LAW ENFORCEMENT
	NUMEROUS LOW WAT	ER CROSSING CLOSED E ROAD.	IS MO	RNING AND SOME
0418 AM 03/20/2012	FLASH FLOOD	NEW BRAUNFELS COMAL		29.70N 98.12W EMERGENCY MNGR
	NUMEROUS ROAD CL	OSURES ACROSS CITY	DUE T	O WATER OVER
0430 AM 03/20/2012	FLASH FLOOD	5 W GONZALES GONZALES	TX	29.51N 97.53W LAW ENFORCEMENT

NUMEROUS RAODS CLOSED DUE TO FLOODING... INCLUDING

HIGHWAYS 1680 AND 532.

0430 AM 03/20/2012	FLASH FLOOD	4 E GONZALES GONZALES	TX	29.52N 97.38W COCORAHS	
	RAPID RISES OF WAR	ATER OVER ROADWAYS	ON FM	532 AND FM1680.	
0445 AM 03/20/2012		5 N LEXINGTON LEE		30.49N 97.01W LAW ENFORCEMENT	
	LOW WATER CROSSI	NGS CLOSED NEAR HIG	HWAY 2	216 AND 334.	
0500 AM 03/20/2012		CEDAR CREEK BASTROP		30.09N 97.50W LAW ENFORCEMENT	
	JENKIINS RD. ANS	D CR 1764 AND FM 53	5 ARE	CLOSED DUE TO	
0600 AM 03/20/2012	HEAVY RAIN M2.74 INCH	LA VERNIA WILSON	TX	29.35N 98.11W COCORAHS	
0600 AM 03/20/2012	TSTM WND GST E50 MPH	LA VERNIA WILSON	TX	29.35N 98.11W COCORAHS	
0755 AM 03/20/2012	FLASH FLOOD	4 E NEW BRAUNFELS GUADALUPE			
	SAUR LN CLOSED DUE TO FLOODED LOW WATER CROSSING				
0757 AM 03/20/2012	FLASH FLOOD	9 ENE GONZALES GONZALES	TX	29.56N 97.31W DEPT OF HIGHWAYS	
	FM532 CLOSED AT : FLOODED	PEACH CREEK DUE TO	LOW WA	ATER CROSSINGS	
0825 AM 03/20/2012	FLASH FLOOD	2 E MOULTON LAVACA	TX	29.57N 97.11W DEPT OF HIGHWAYS	
	FM957 FROM MOULT	ON TO US HWY77 CLOS	ED DUE	E TO FLOODED	

FM957 FROM MOULTON TO US HWY77 CLOSED DUE TO FLOODED LOW WATER CROSSING

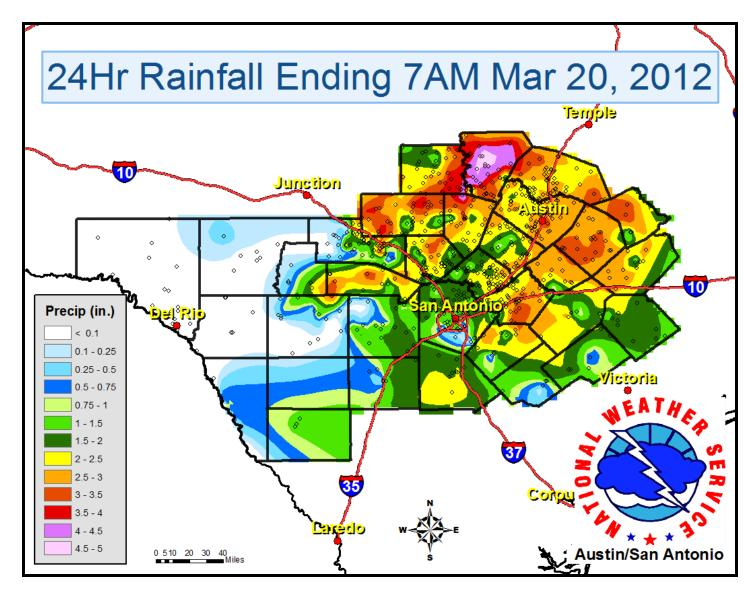


Figure 10. Preliminary 24-hour rainfall map from Cooperative, CoCoRaHS and other agency raingauge network observations.

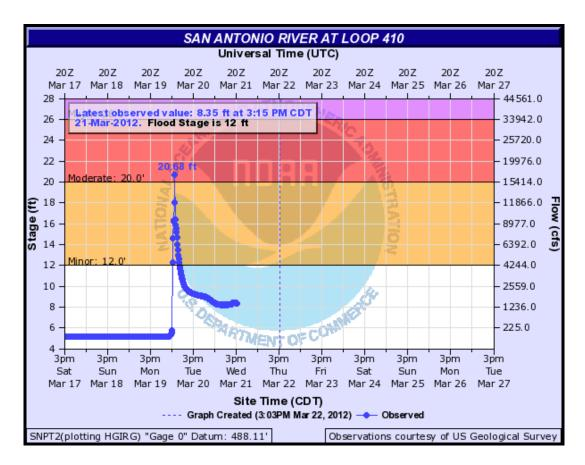


Figure 11. Hydrograph of the river gauge on the San Antonio River at Interstate Loop 410.

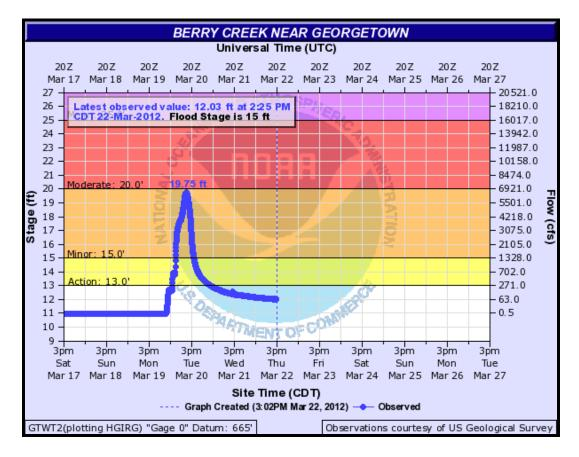


Figure 12. Hydrograph of the river gauge on Berry Creek near Georgetown.