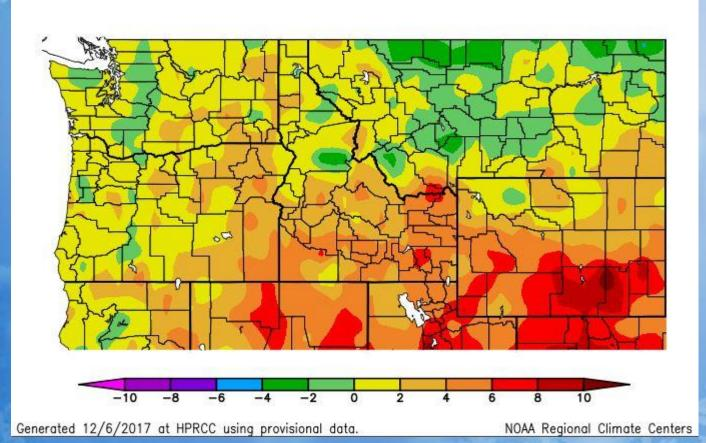
The Month In Review

November 2017

National Weather Service Pendleton, Oregon

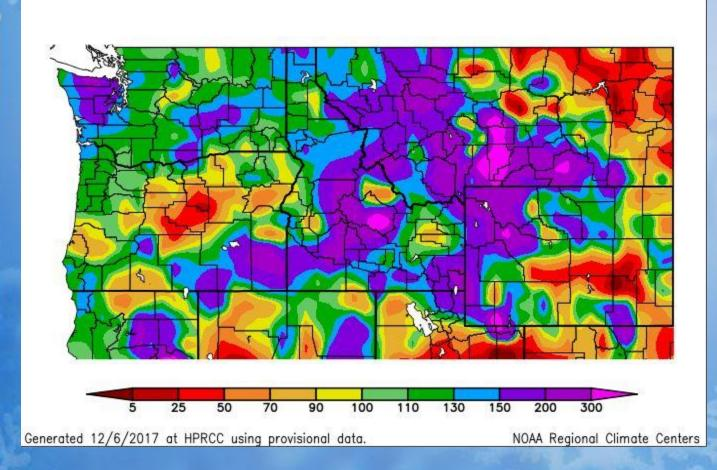
Departure from Normal Temperatures

Departure from Normal Temperature (F) 11/1/2017 - 11/30/2017



Percent of Normal Precipitation (%)

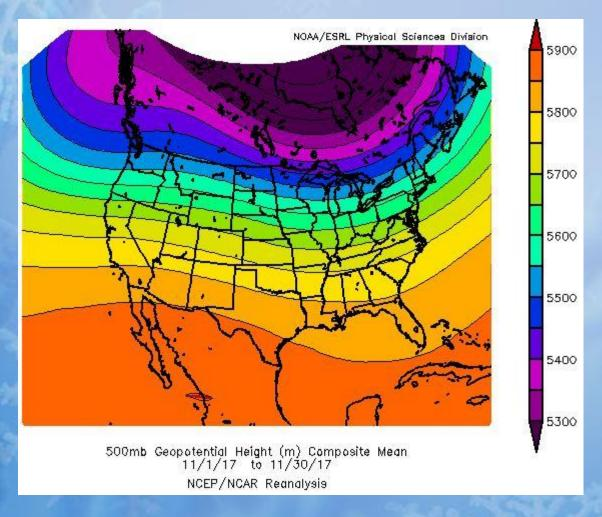
Percent of Normal Precipitation (%) 11/1/2017 - 11/30/2017



Select November Averages and Departures

	Max T	Max T D	Min T	Min T D	Avg T	Avg T D	PCPN	PCPN D
Yakima	50.1	2.2	32.3	5.5	50.1	2.2	1.14	0.09
Kennewick	53.0	2.4	36.8	1.3	44.9	1.8	1.3	0.30
Walla Walla	51.7	3.2	37.6	2.4	44.7	2.8	2.88	0.01
The Dalles	51.6	1.3	37.3	1.6	44.5	1.5	2.20	0.04
Redmond	51.5	2.6	28.5	2.7	40.0	2.6	0.47	-0.49
Pendleton Airport	51.9	2.7	34.6	0.6	43.0	1.7	1.56	0.04
La Grande	50.0	0.38	32.5	2.6	41.2	3.2	2.08	0.05

November 2017 Average Weather Pattern



The upper level pattern (500 mb) was generally from the west-southwest. This led to near normal temperatures and precipitation for the month without any extreme cold or warm periods. The warmest day of the month was on Thanksgiving Day when temperatures soared to near 70 degrees F. in the lower elevations, which is not that unusual even for November.

Record Warm November Temperatures

City	New Record	Previous Record
Pendleton, Airport, OR	70, 11/24	66, 1959
Meacham, OR	60, 11/24	57, 1954
Redmond, OR	67, 11/24	65, 1959
The Dalles, OR	67, 11/24 tied	67, 1929
Yakima, WA	69, 11/24 tied	69, 1959
Hermiston, OR	70, 11/24	69, 1913

Heavy Snow in the Higher Elevations

Office	Report Time	Report Time UTC	County	Location	ST	Event Type	Mag. Source	Lat	Lon Remark
PDT	11/5/17 8:00	11/5/17 16:00	DESCHUTES	5 NNW LA PINE	OR	SNOW	5.00 TRAINED SPOTTER	43.74	-121.54 NEW SNOW ACCUMULATION OF 5 INCHES.
PDT	11/5/17 8:52	11/5/17 16:52	KITTITAS	1 SE ELLENSBURG	WA	SNOW	1.50 TRAINED SPOTTER	46.99	-120.53 SNOW ACCUMULATION SINCE MIDNIGHT.
PDT	11/5/17 10:00	11/5/17 18:00	KITTITAS	EASTON	WA	SNOW	4.00 CO-OP OBSERVER	47.23	-121.18
PDT	11/5/17 19:15	11/6/17 3:15	UMATILLA	4 NW MEACHAM	OR	SNOW	5.00 TRAINED SPOTTER	45.55	-118.475 INCHES OF NEW SNOW SINCE 6AM TODAY. TOTAL SNOW SINCE SATURDAY AFTERNOON IS 8 INCHES. ELEVATION 3735 FEET.
PDT	11/5/17 20:16	11/6/17 4:16		FLORA	OR	SNOW	5.00 DEPT OF HIGHWAYS		-117.315 INCHES OF NEW SNOW IN THE PAST 24 HOURS. ELEVATION 4360 FEET.
PDT	11/6/17 7:11	11/6/17 15:11		MEACHAM	OR	SNOW	0.00 DEPT OF HIGHWAYS	45.51	-118.42 THE MEACHAM COOP REPORTED 5 NEW INCHES OF SNOW. ODOT REPORTED BLACK ICE ON THE ROAD THIS MORNING AT MEACHAM AND A VEHICLE ACCIDENT WITH HAZMAT CLEAN UP. WESTBOUND AND EASTBOUND LANES ARE BOTH CLOSED ON THE I 84 FROM MP-216 THROUGH THE OREGON, IDAHO BORDER.
PDT	11/8/17 16:03	11/9/17 0:03	DESCHUTES	2 E TUMALO	OR	FREEZING RAIN	0.10 TRAINED SPOTTER	44.15	-121.30
PDT	11/9/17 7:30	11/9/17 15:30	JEFFERSON	8 NW TERREBONNE		SNOW	2.00 TRAINED SPOTTER	44.44	-121.272 INCHES OF NEW SNOW IN THE PAST 12 HOURS. ELEVATION 2770 FEET.
PDT	11/9/17 8:29	11/9/17 16:29	KITTITAS	1 SE ELLENSBURG			2.00 TRAINED SPOTTER	46.99	-120.532 INCHES OF NEW SNOW SINCE 3AM. ELEVATION 1758 FEET.
PDT	11/19/17 19:30	11/20/17 3:30		SW EASTON		HEAVY SNOW	1.50 TRAINED SPOTTER	47.23	-121.181.5 INCHES IN ONE HOUR. CURRENTLY 32 DEGREES.
PDT	11/19/17 22:00	11/20/17 6:00	KITTITAS	CLE ELUM	WA	SNOW	3.00 PUBLIC	47.19	-120.93
									100000

Twice during November there were snow events that dropped several Inches of snow over the higher terrain as shown above.

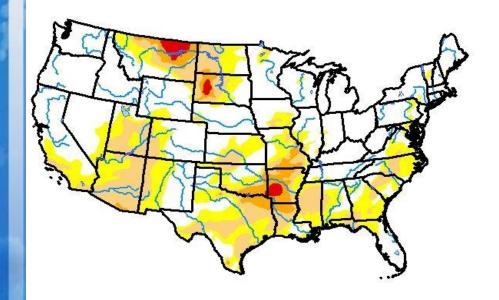
Monthly Total Precipitation and Snowfall

Location	Total Monthly Precip	Total Snowfall
Easton	8.25"	9.5"
Ellensburg	1.81"	M
Yakima	1.14"	0.4"
Pasco	1.17"	T
The Dalles	2.05"	M
Walla Walla	2.88"	Т
Hermiston	0.96"	0.0"
Pendleton	1.56"	0.0"
Redmond	0.47"	Τ
Meacham	5.56"	13.5"
John Day	1.23"	M
Mt Adams RS	4.48"	2.0"

Monthly Max & Min Temperatures

Location	Highest Maximum Temperature	Lowest Minimum Temperature		
Pendleton, OR	70	19		
Redmond, OR	67	13		
Pasco, WA	70	21		
Yakima, WA	69	25		
Walla Walla, WA	65	26		
Bend, OR	65	19		
Ellensburg, WA	56	22		
Hermiston, OR	70	18		
John Day, OR	70	20		
La Grande, OR	60	19		
Prineville, OR	67	18		
The Dalles, OR	66	27		

U.S. Drought Monitor Continental U.S. (CONUS)



November 28, 2017

(Released Thursday, Nov. 30, 2017) Valid 7 a.m. EST

Drought Conditions (Percent Area)

<u> </u>	None	D0-D4	D1-D4	D2-D4	D3-D4	D4
Current	57.34	42.66	21.14	4.88	1.03	0.00
Last Week 11-21-2017	63.18	36.82	15.40	4.14	0.75	0.00
3 Month's Ago 08-29-2017	71.43	28.57	11.82	5.74	2.65	1.21
Start of Calendar Year 01-03-2017	53.89	46.11	22.53	8.63	3.15	0.96
Start of Water Year 09-26-2017	63.07	36.93	13.81	4.99	2.36	0.87
One Year Ago	43.69	56.31	31.46	16.60	8.66	2.68

Intensity:

D0 Abnormally Dry
D1 Moderate Drought
D2 Severe Drought
D3 Extreme Drought
D4 Exceptional Drought

D2 Severe Drought

The Drought Monitor focuses on broad-scale conditions. Local conditions may vary. See accompanying text summary for forecast statements.

Author:

David Simeral Western Regional Climate Center

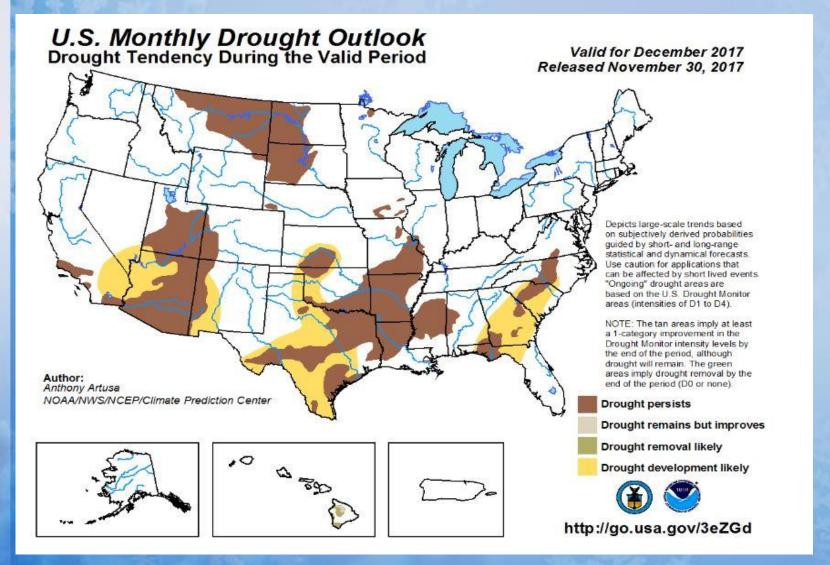






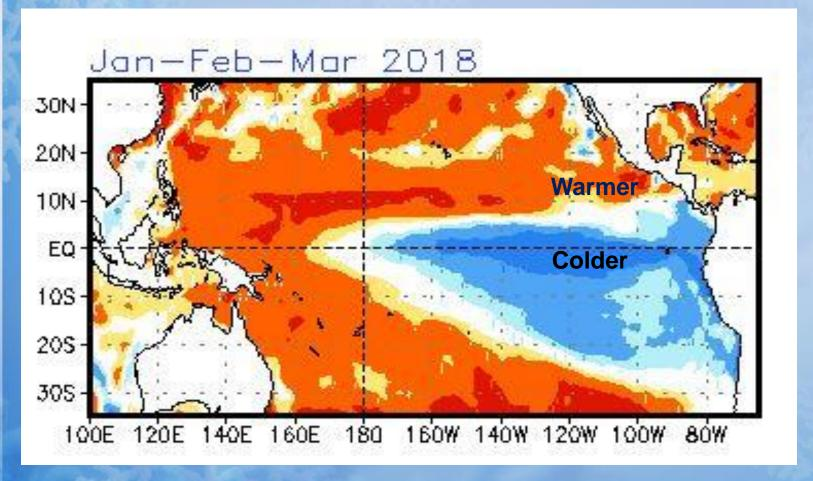


For the most part the Month of November had normal drought conditions. Looking at the map you can see that Oregon and Washington is in the white, indicating normal conditions, as of November 28th, 2017.



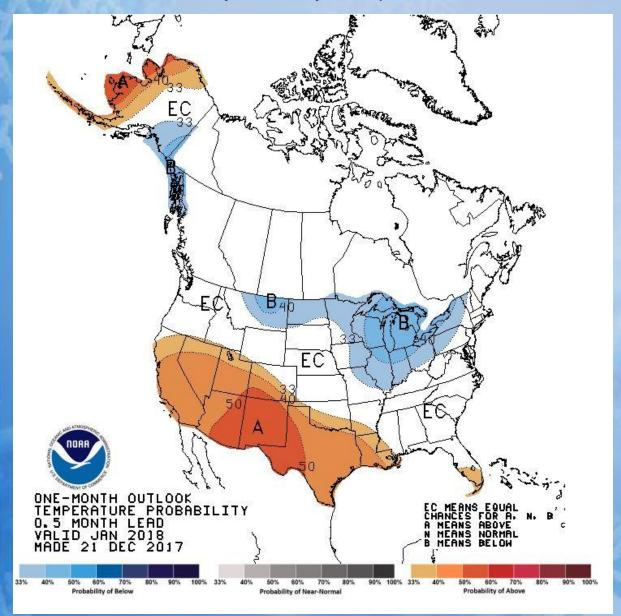
For the month of December, 2017, the drought outlook calls for near normal drought conditions with both Oregon and Washington in the white, indicating Normal conditions.

Winter El Nino/La Nina Outlook, Jan - March 2018



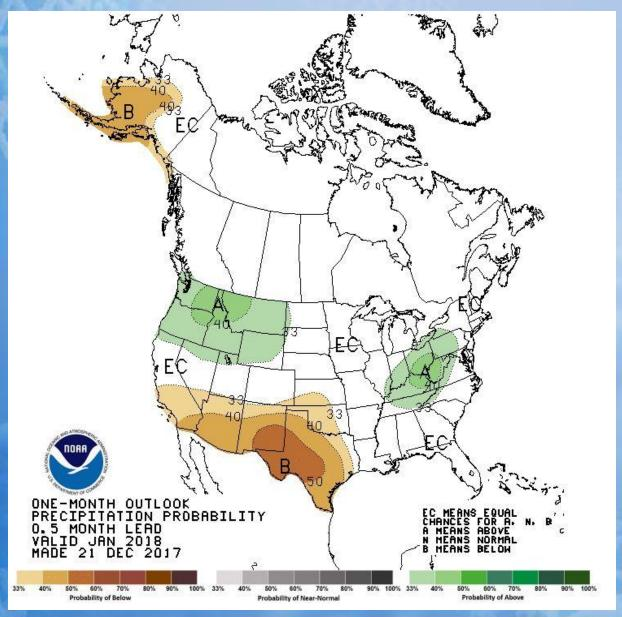
For the winter months of January – March the Sea Surface Temperatures that are in Blue near the equator indicate a somewhat La Nina episode, but the SST's just off the west coast are forecast to be warmer than normal, indicating an El Nino episide. The result is an "in between" or neutral Enso event…i.e. neither an El Nino nor La Nina event.

January Monthly Temperature Outlook



Through the month of January we can expect equal chances of above or below normal temperatures over the Pacific Northwest.

January Monthly Precipitation Outlook



Through the month of January we can expect above normal chances of precipitation over Oregon and Washington.



Thank You!