

### August 2019 Weather Summary

August ended up being one of the warmest August months on record for many sites around the area. Of course when warm records are being broke that usually means a drier than normal month, which was true for a large part of the Borderland. Most sites saw their mean daily temperature running about 3 to 5 degrees above normal. El Paso International Airport broke the all time August record for most days above 100 degrees, totaling 19 days for the month. Unless we can add 2 more 100 degree days this month, the summer of 2019 at El Paso will remain in 4<sup>th</sup> place for most 100 degree days—at 47.

Though August was not an overly wet month, we did see much of the area closer to, or slightly above normal compared with July. Most counties had at about one-third to one-half of their area at or slightly above normal. Two of the drier counties in July (Dona Ana and Luna) saw August monthly rainfall closer to normal. While it hasn't been a banner monsoon season rainfall (see map), most areas are either just a bit below or a bit above normal (if you include early June rainfall in the totals)-the glaring exception being El Paso and southern Dona Ana Counties.

### August 2019 Weather Summary, cont'd

Looking ahead to September-average temperatures continue to gradually cool. The average high at El Paso International Airport is 91 on the 1<sup>st</sup> and 83 on the 30<sup>th</sup>. Daylight also slowly shrinks, with 12 hours and 49 minutes of sunshine on the 1<sup>st</sup>, to 11 hours and 53 minutes on the final day of the month. Our September full moon (Harvest Moon) is on the 14<sup>th</sup>. Meteorological Autumn begins on September 1<sup>st</sup>, while Astronomical Autumn begins on September 23<sup>rd</sup>, which is the Autumnal Equinox.









#### August Lightning Show









#### August Lightning Show







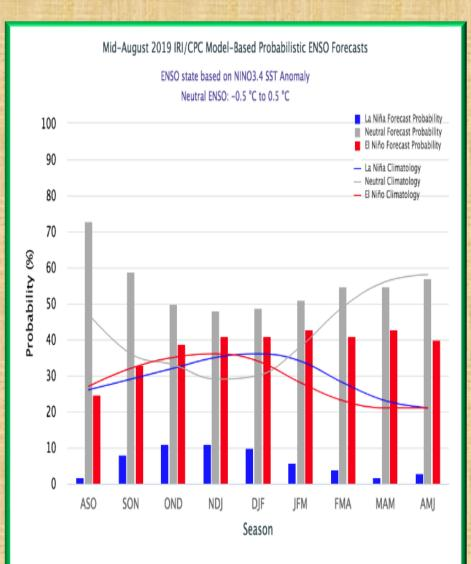
# El Niño Advisory has been cancelled

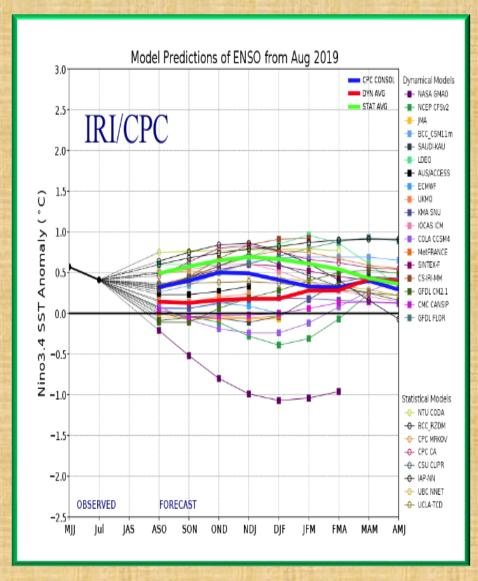
### **ENSO Alert System**

- ► El Niño or La Niña Watch: Issued when conditions are favorable for the development of El Niño or La Niña conditions in the next six months.
- ➤ El Niño or La Niña Advisory: Issued when El Niño or La Niña conditions are observed and expected to continue.

#### ENSO Forecast

### ENSO is now in a weak El Niño phase but will soon drop into a neutral position.

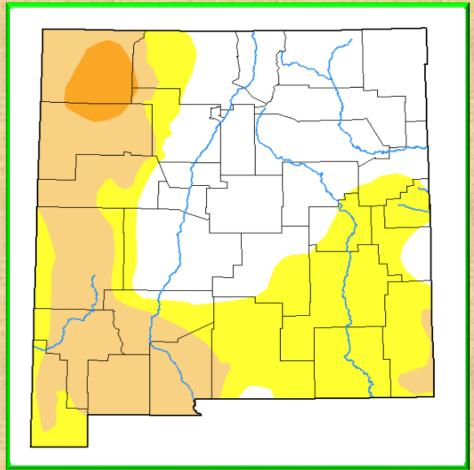




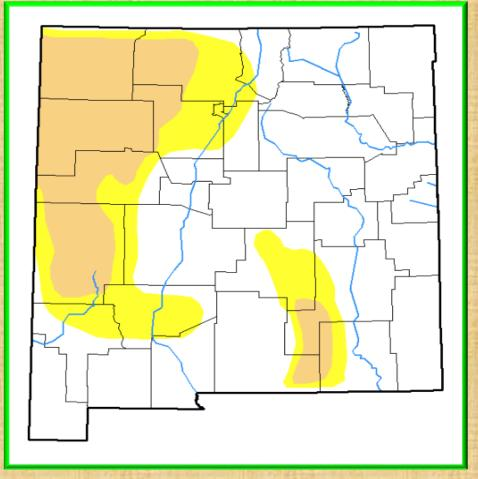
#### **Current drought conditions for** New Mexico and 3 month change

- Abnormally Dry D0
- Moderate Drought D1
- Severe Drought D2
- Extreme Drought D3
- Exceptional D4

#### **August 27 2019**



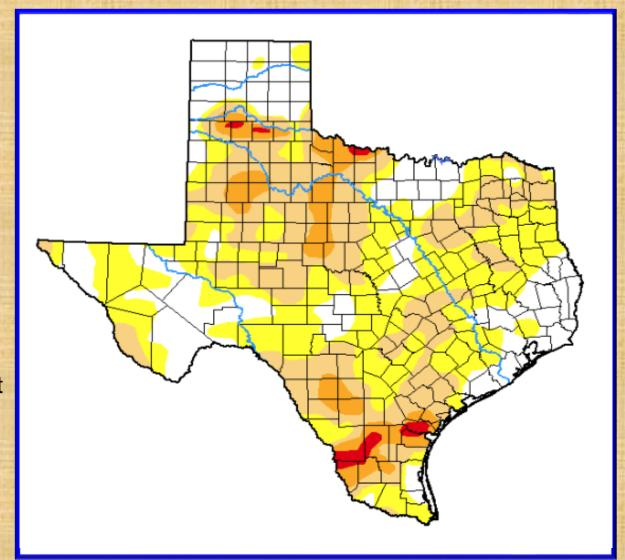
#### May 28, 2019



#### Current drought conditions for Texas as of August 27, 2019

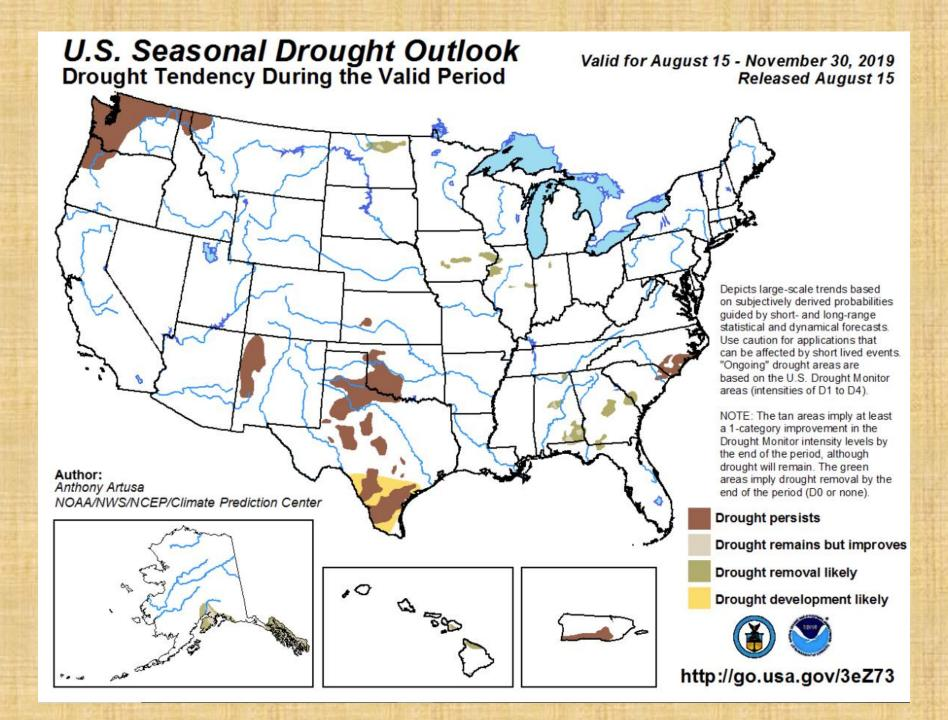


- DO Abnormally Dry
  - D1 Moderate Drought
  - D2 Severe Drought
- 3 Extreme Drought
- □4 Exceptional Drought

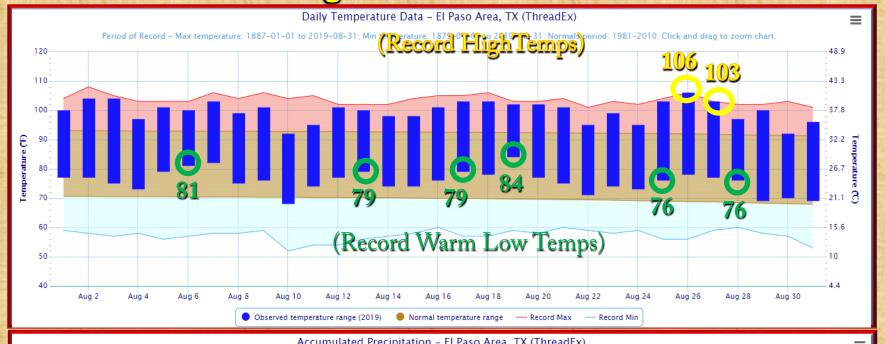


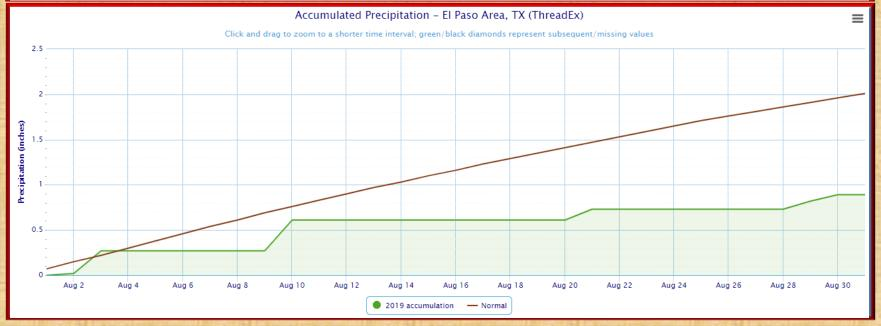
**Build your own custom slider maps here at:** 

http://droughtmonitor.unl.edu/Maps/ComparisonSlider.aspx

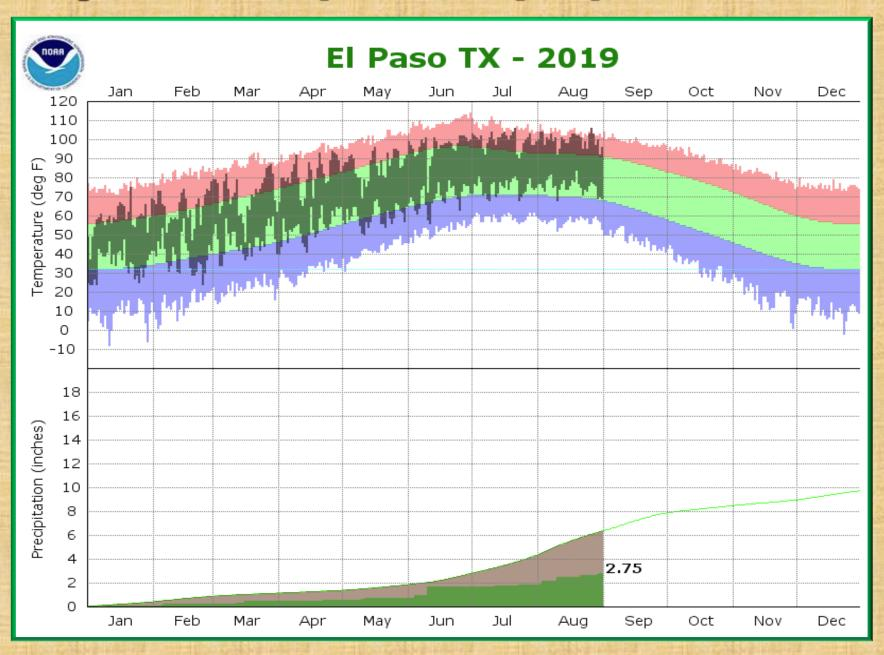


### Temperature and precipitation data for August 2019 in El Paso 104





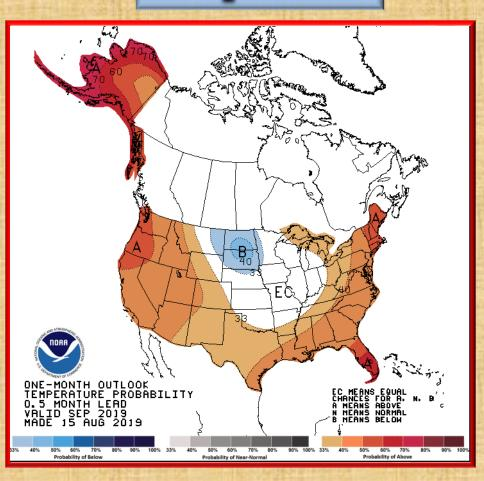
#### 2019 year-to-date temperature and precipitation data El Paso

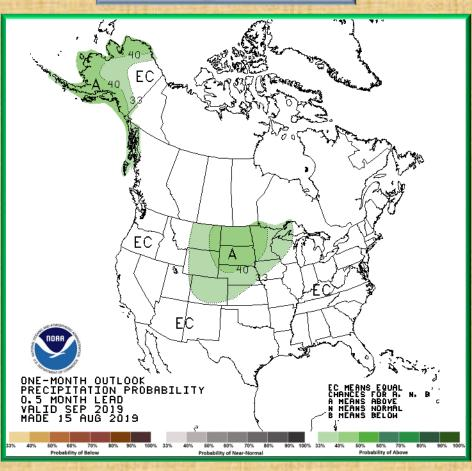


# Temperature and precipitation outlook for September 2019

Temperature

#### Precipitation

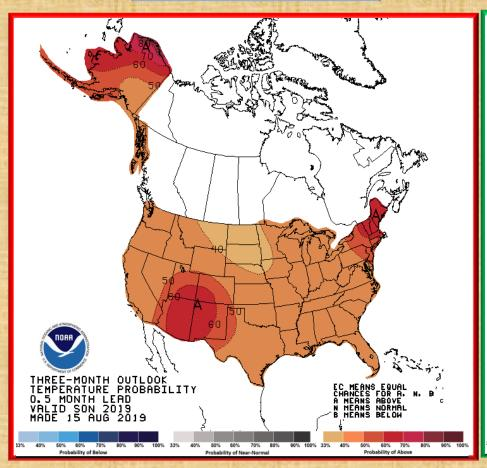


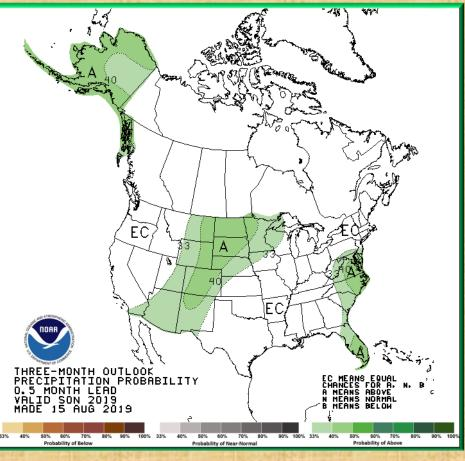


# Temperature and precipitation outlook For September-November 2019

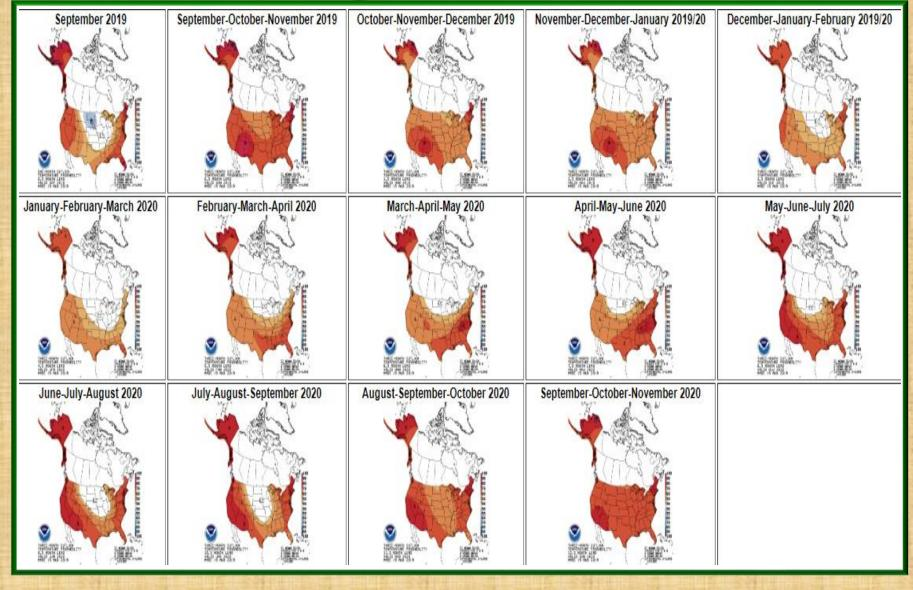
**Temperature** 

Precipitation

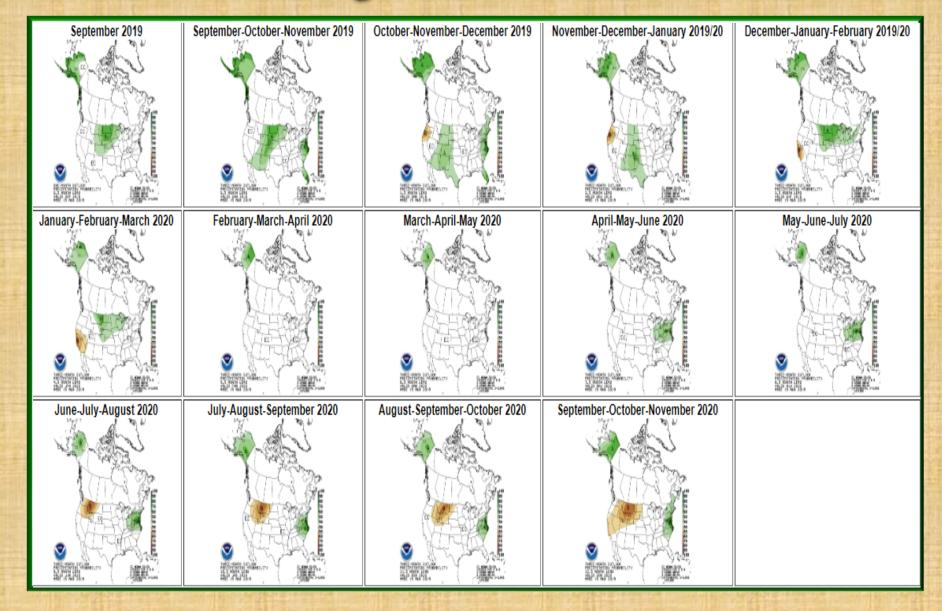




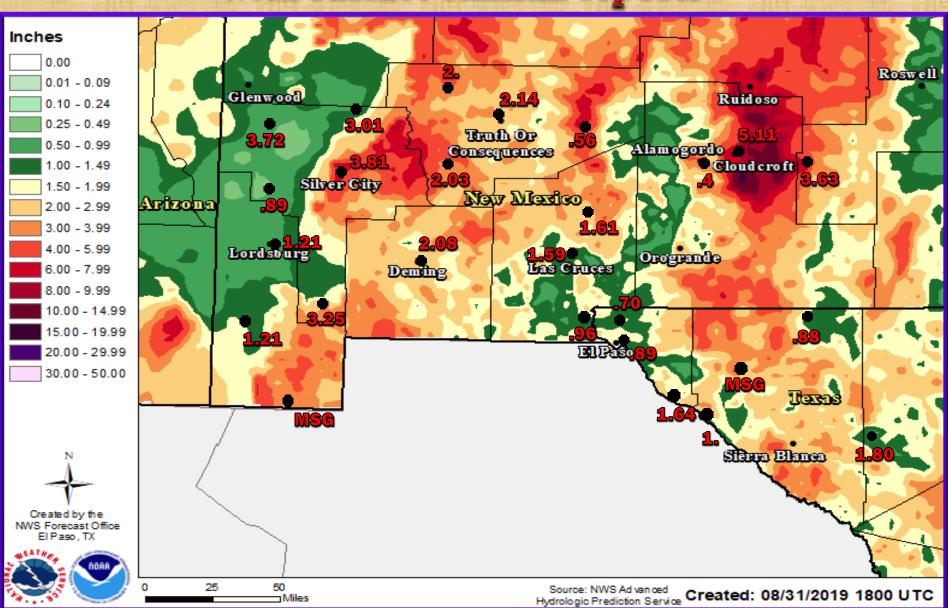
# Temperature Outlook Through November 2020



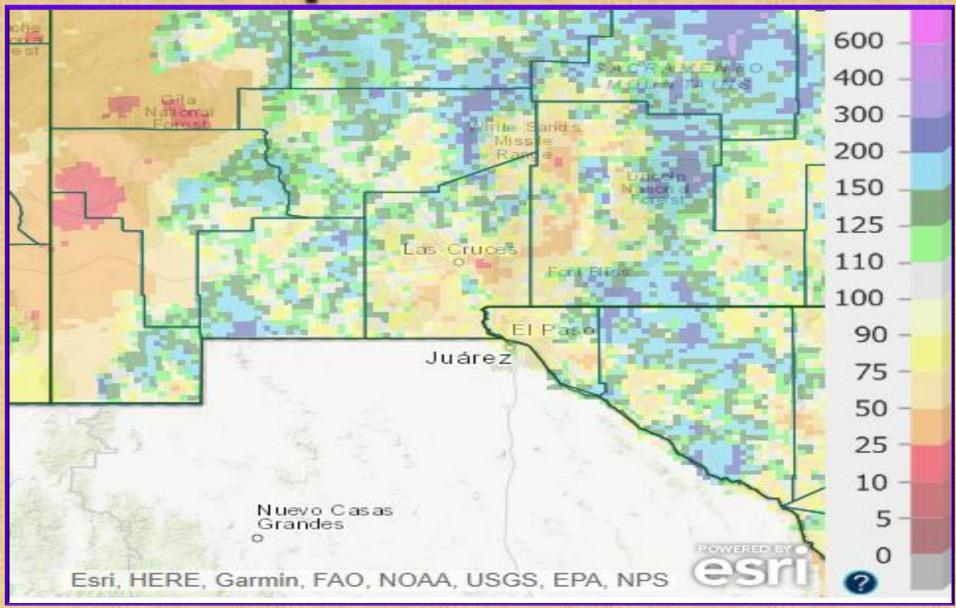
# Precipitation Outlook Through November 2020



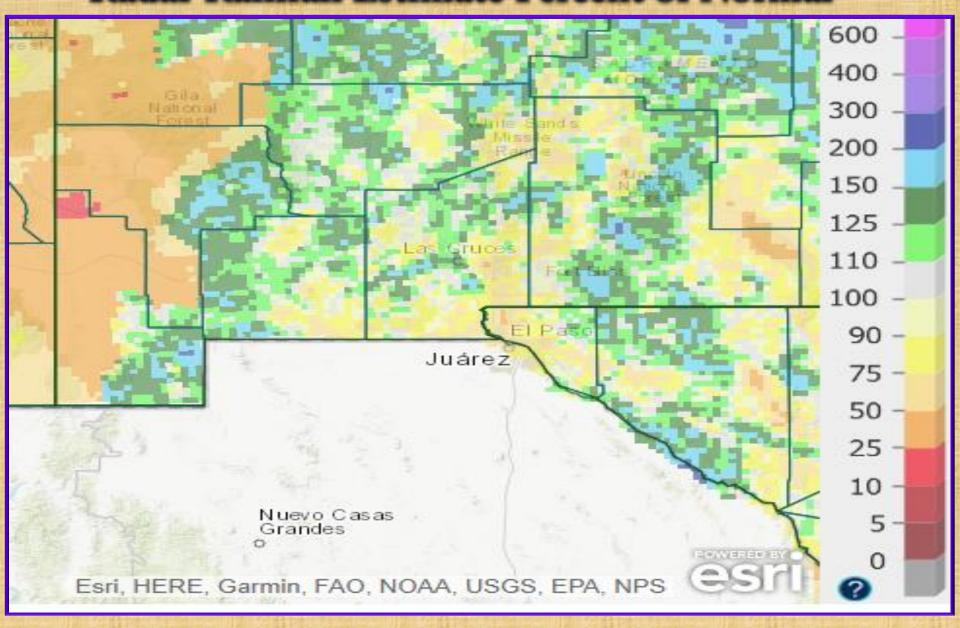
# August 2019 radar rainfall estimate with surface rainfall reports



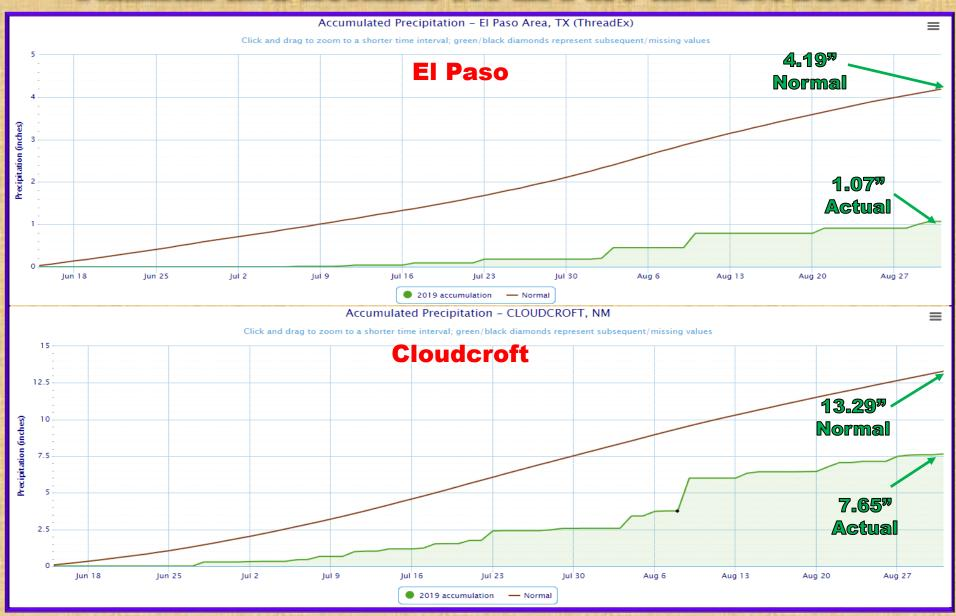
# August 2019 radar rainfall estimate percent of normal



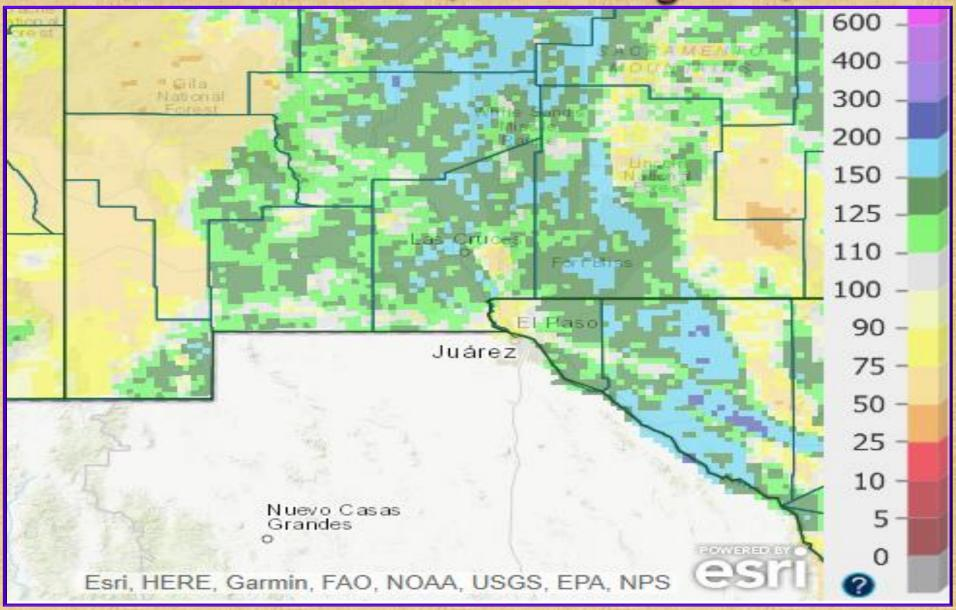
### Monsoon (Jun-Aug) Season So Far-Radar Rainfall Estimate Percent of Normal



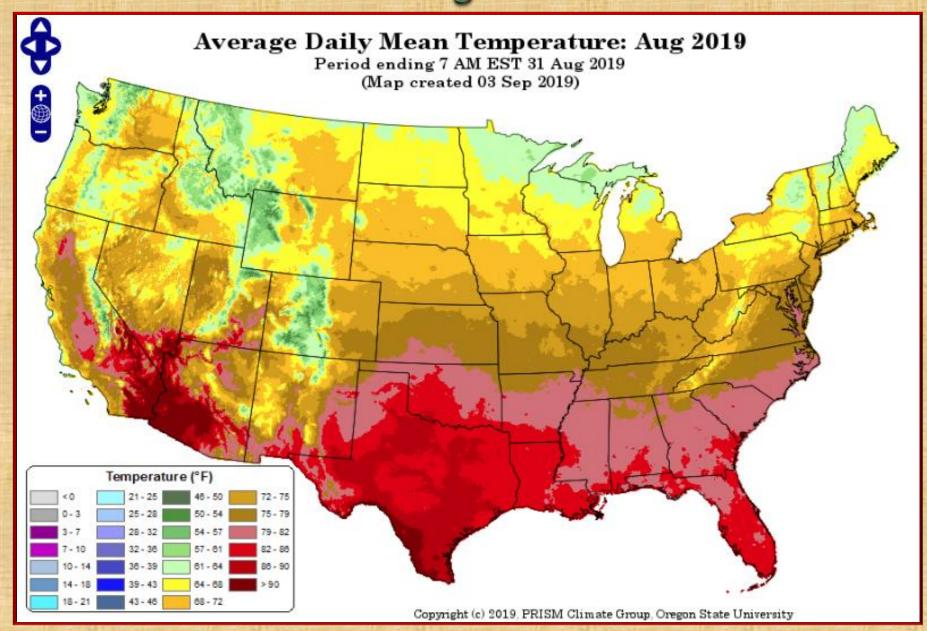
### Monsoon (Jun 15-Aug 31) Season So Far-Rainfall and normals for El Paso and Cloudcroft



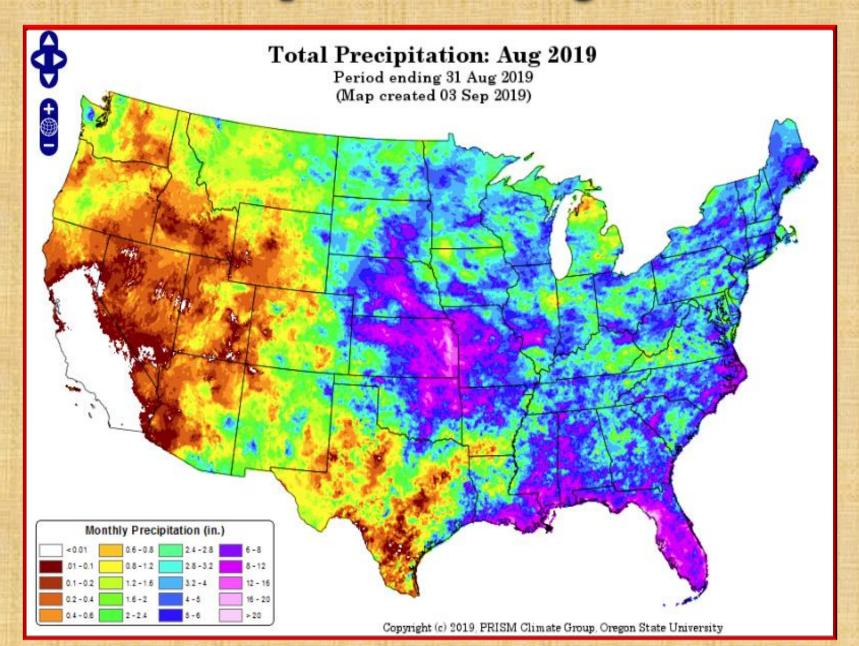
# Radar rainfall estimate percent of normal for the Water Year (Oct 1 to August 31)



## Average Daily Mean Temperature for August 2019

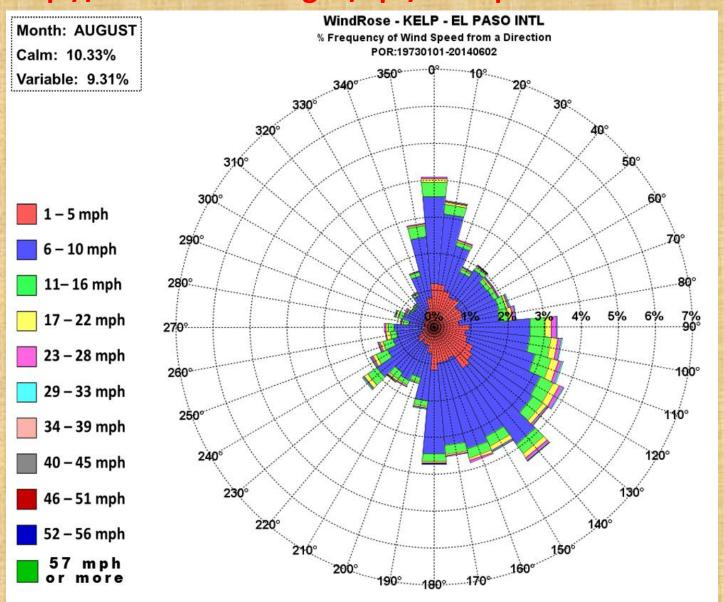


### Total Precipitation for August 2019



### Special Features

#### http://www.srh.noaa.gov/epz/?n=elpwindrosedata



### Selected weather reports August 2019

Date/Time	Location (County)	Event
AUGUST 14 837 PM	EL PASO 3NW-EL PASO	57 MPH WIND GUST-TSTORM
AUGUST 14 730 PM	OROGRANDE 4NW-OTERO	55 MPH WIND GUST-TSTORM
AUGUST 14 726 PM	DRIPPING SPRINGS-DONA ANA	55 MPH WIND GUST-TSTORM
AUGUST 14 715 PM	WSMR MAIN POST-DONA ANA	54 MPH WIND GUST-TSTORM
AUGUST 22 500 PM	MIMBRES-GRANT	1.06 INCH HEAVY RAIN
AUGUST 27 635 PM	CORONADO HILLS, EL PASO-EL PASO	1.75 INCH HAIL
AUGUST 27 655 PM	UT EL PASO-EL PASO	1.75 INCH HAIL
AUGUST 28 200 AM	OLIVER LEE STATE PARK-OTERO	1.50 INCH HAIL



Local forecast by "City, St" or ZIP code

Heavy Rain and Flash Flooding Possible Over Parts of the Eastern United States

Heavy rainfall is expected over portions of the eastern United States through Thursday. Flooding and flash flooding will be possible in some areas. Click the "Read More" link for excessive rainfall forecasts from the Weather Prediction Center. Read More >

Location Help **NWS EI Paso** El Paso, TX Weather.gov > El Paso, TX Weather Forecast Office Customize Your Weather.gov Current Hazards Current Conditions Radar Forecasts Rivers and Lakes Climate and Past W City, ST Today ZIP Code Remember Me Wednesday Weather Forecast Office El Paso, TX Warmer with a Few Artinoon Storms September 27, 2016 4:43 PM Get Weather Local forecast by "City, St" or ZIP code Heavy rain expected across the Mid-Atlantic region and central Appalachians. Heavy rainfall is possible over portions of the eastern United States today, with the highest risk across the Mid-Atlantic and central Enter location .. Go Appalachians. Click the "Read More" link for excessive rainfall forecasts from the Weather Prediction Center. Afternoon showers and Location Help thunderstorms are possible over portions of the Southwest and southern Rockies through Friday. Read More > Monthly Weather Digest El Paso, TX Customize Weather.gov > El Paso, TX > Monthly Weather Diges Dell City Current Hazards Current Conditions Radar Forecasts Rivers and Lakes Climate and Past Weather Local Programs Southern New Mexico and Far West Texas has a variety of Enter Your City, ST or veather from month to month. Conditions can range from extreme drought, to heavy flooding rains, from record breaking heat to bone chilling cold. Below you will find past weather highlights from the area that the NWS office in Santa Teresa NM erra Blanca Get Weather covers. This area includes the following counties in New Mexico: Hudspeth, Grant, Luna, Sierra, Doña Ana and Otero and the following counties in Texas: El Paso and Hudspeth. weather.gov/epz

Weather Digest Southwest Weather Bulletins January 2005 Spring Fall February 2006 Spring Fall March 2007 Spring Fall 2008 Spring Fall April May 2009 Spring Fall June 2010 Spring Fall July 2011 Spring Fall 2012 Spring Fall August 2013 Spring Fall September 2014 Spring Fall October November December

Don't Forget-Current and past issues of our Weather Digest are available on our website at http://www.weather.gov/epz/

**Just click on "Local Programs>Weather** Digest", then choose which month's Digest to view. Also, though discontinued, don't forget to check out our back issues of Southwest Weather **Bulletin.** 

